2022Annual Report

Canada CommunityBuilding Fund BC UBCM



Acknowledgements

This Annual Report covers the disbursements and expenditures of the Canada Community-Building Fund for the period of January 1, 2022 to December 31, 2022, and is in accordance with reporting requirements outlined in Schedule D of the 2014-2024 Administrative Agreement on the Canada Community-Building Fund in British Columbia between Canada, the Province of British Columbia, and the Union of British Columbia Municipalities. This report provides an overview of the projects reported by Ultimate Recipients in 2022, and includes the results of the annual UBCM Canada Community Building Fund (Appendix B), The Financial Report Table (Appendix A) and a detailed list of all projwects reported in 2022 (Appendix C).



City of Langford / Station Avenue Revitalization



Letter of Transmittal



The Union of BC Municipalities is pleased to convey the 2022 Annual Report for the Canada Community-Building Fund in British Columbia.

This regular investment enables local governments to meet the needs of growing communities with vibrant cultural amenities, upgraded utilities, and the core services needed for British Columbians to thrive.

In 2022, CCBF funded as many as 920 projects throughout BC that ranged from recreational facilities to wastewater programs, from community energy systems to broadband connectivity upgrades, and more. The diversity of these projects demonstrates the program's effectiveness in meeting the complex needs of BC's communities. CCBF in BC demonstrates the best of what happens when all orders of government work collaboratively. With symbiotic priorities and respect for jurisdictional expertise, BC neighbourhoods thrive.

CCBF funding has become a critical resource for BC local governments to meet the needs of their residents, supporting productivity and economic growth, clean environment, and strong cities and communities. It is our pleasure to administer the CCBF on behalf of the Government of Canada and the Province of British Columbia. We look forward to many more projects that will strengthen BC communities with sustainable infrastructure and amenities.

Councillor Trish Mandewo UBCM President



Contents

| Acknowledgements | 2 |
|--|----------|
| Letter of Transmittal | 3 |
| Canada Community-Building Fund in British Columbia | 5 |
| Program Streams | 6 |
| Strategic Priorities Fund | 7 |
| Community Works Fund | 8 |
| Greater Vancouver Regional Fund | 9 |
| | 10 |
| Investment Category Overview | |
| Local Roads, Bridges, and Active Transportation | 11 |
| Public Transit | 14 |
| Recreation and Sport | 15 |
| Drinking Water | 18 |
| Wastewater and Stormwater | 20 |
| | 22 |
| Community Energy Systems | 24 |
| | 26 |
| | 30 |
| The state of the s | 32 |
| Greater Vancouver Regional Fund | 33 |
| Asset Management | 34 |
| Local Government Outreach | 36 |
| Recipient-led Communications | 37 |
| | 38 |
| | 39 |
| | 41 |
| Appendix B: Results of the Annual Canada Community-Building Fund Audit | 42 49 |



Canada Community-Building Fund in British Columbia

The Canada Community-Building Fund (CCBF) provides dedicated and predictable federal funding for investments in infrastructure priorities that directly benefit communities across Canada. The CCBF currently delivers \$2.2 billion nationally to all provinces and territories for municipal and regional projects.

In British Columbia, the CCBF program is administered by the Union of BC Municipalities (UBCM) through a tripartite agreement between the Government of Canada, the Province of BC, and the UBCM. The Agreement sets out the terms and conditions of the program, including the allocation formula, program delivery, and eligible investment categories. British Columbia's share of the CCBF transfer equates to over \$300 million annually. Local governments utilize these funds for critical local services such as the provision of safe water, reliable public transit, and access to recreational facilities.

This 2022 Canada Community Building Fund Annual Report provides an overview of CCBF investments in BC from January 1, 2022, to December 31, 2022. During this period, UBCM transferred \$489 million of CCBF funding to local governments and TransLink through three distinct funding programs: the Community Works Fund; the Strategic Priorities Fund; and the Greater Vancouver Regional Fund.

Some of this year's highlights include:

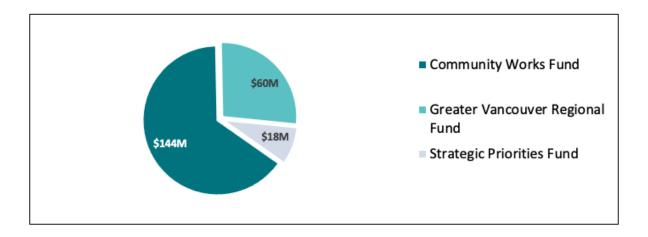
- \$489 million transferred to CCBF recipients;
- \$225 million in reported CCBF spending by recipients;
- 920 distinct projects reported, including 303 new; 220 ongoing; and 420 completed;
- 125 kilometers of new or upgraded road, sidewalk and multi-use path completed;
- 6 kilometers of drinking water pipe installed or improved, and;
- 46 new or upgraded public parks.
- Record expenditure in the Local Roads, Bridges, and Active Transportation and the Recreation and Sport Infrastructure categories;



Program Streams

The Canada Community-Building Fund is delivered in BC through three distinct program streams: the Strategic Priorities Fund (SPF); the Community Works Fund (CWF); and the Greater Vancouver Regional Fund (GVRF).

| Program Stream | 2022 Expenditure | 2022 Project Count |
|---------------------------------|------------------|--------------------|
| Strategic Priorities Fund | \$17,993,530 | 24 |
| Community Works Fund | \$143,756,895 | 883 |
| Greater Vancouver Regional Fund | \$59,519,931 | 13 |





District of Sechelt / Sechelt Airport Runway Lighting Upgrade



Strategic Priorities Fund

The Strategic Priorities Fund (SPF) is an application-based grant available to local governments outside of the Metro Vancouver region that supports projects that are large in scale, regional in impact or innovative. SPF intakes in 2015, 2017 and 2022 resulted in the approval of 220 projects totalling over \$398 million in CCBF funding.

The 2022 intake was the final intake of the 2014 – 2024 CCBF agreement. This intake resulted in 45 approved projects with a funding commitment of \$103.5 million.

In 2022, 24 SPF projects utilized nearly \$18 million in funding from the CCBF and 19 of these were completely constructed during the program year.



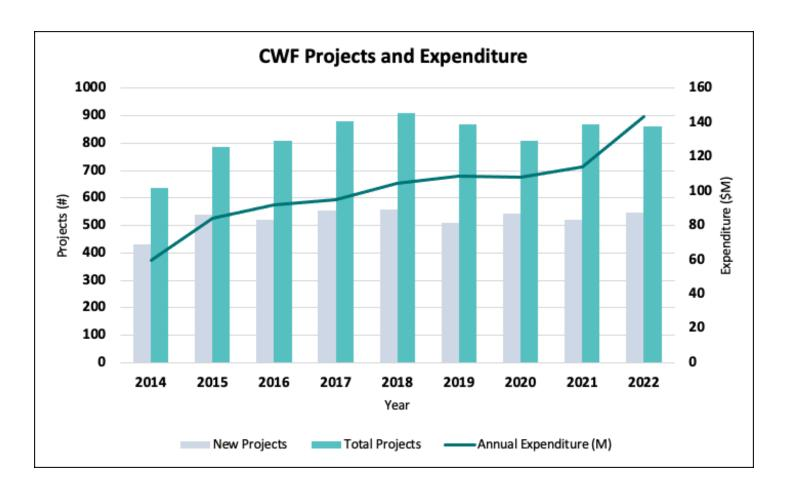
Regional District of Central Kootenay / Trail to Nelson Fibre Transport Expansion in the Columbia Basin



Community Works Fund

The Community Works Fund (CWF) provides upfront funding to each local government in BC based on a per-capita allocation with a funding floor. The CWF program design recognizes that local governments are best positioned to identify the capital spending priorities for their community or region. The CWF stream allows communities to commit the funding to projects that align with eligible categories. Local governments in BC report annually to UBCM on project expenditures, outputs and outcomes.

Since the CCBF program began in 2005, over 5,000 individual CWF projects have been undertaken by recipients. In 2022, recipients reported spending of \$143 million for over 850 projects, the highest level of annual spending reported to date.



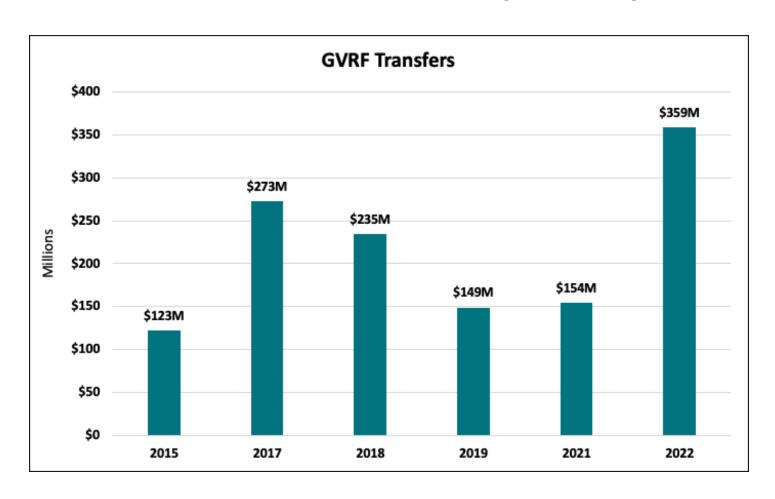


Greater Vancouver Regional Fund

The Greater Vancouver Regional Fund (GVRF) provides funding for regional transportation investments that directly benefit the Metro Vancouver Regional District and its member municipalities.

Projects funded with the GVRF allocation must be regional transportation projects proposed for funding by TransLink and approved by the Metro Vancouver Regional District Board.

The GVRF will deliver approximately \$1.66 billion over ten years in transportation investments that benefit residents in the Metro Vancouver Regional District region.





Summary of Reporting Period

In 2022, the Canada Community-Building Fund continued to deliver critical investments to support local government infrastructure. Strong and well-maintained infrastructure is a cornerstone of vibrant and sustainable communities. These investments not only enhance the quality of life for residents but also foster economic growth and resilience in the face of climate change.

Local Roads, Bridges, and Active Transportation continues to be the largest investment category by both project count and CCBF investment. Local governments count on the CCBF's predictable and stable funding to ensure their residents can move efficiently.

Investment in the Community Energy Systems category increased substantially in 2022. Local governments are increasingly interested in upgrading their facilities to reduce both costs and emissions.

As noted in the 2021 Annual Report, UBCM anticipated that the Fire Halls investment category to grow in popularity substantially in 2022. This expectation was fully realized as there were 22 Fire Hall projects reported in 2022, totalling roughly \$3.4 Million in CCBF spending.

| Investment Category | Spending (Million) | Project Count |
|---|--------------------|---------------|
| Local Roads, Bridges, Active Transportation | \$78.6 | 232 |
| Public Transit (including GVRF) | \$59.8 | 24 |
| Recreational and Sport Infrastructure | \$33.1 | 239 |
| Wastewater and Stormwater | \$14.7 | 74 |
| Drinking Water | \$9.7 | 86 |
| Other* | \$8.1 | 45 |
| Community Energy Systems | \$6.7 | 47 |
| Solid Waste | \$6.0 | 21 |
| Cultural and Tourism Infrastructure | \$4.9 | 48 |
| Capacity Building | \$4.8 | 105 |

^{*}Broadband Connectivity, Regional & Local Airports, Disaster Mitigation, Brownfield Remediation and Fire Halls



Local Roads, Bridges, and Active Transportation

In 2022, the Canada Community-Building Fund continued to deliver critical investments to support local government infrastructure. Strong and well-maintained infrastructure is a cornerstone of vibrant and sustainable communities. These investments not only enhance the quality of life for residents but also foster economic growth and resilience in the face of climate change.

Local Roads, Bridges, and Active Transportation continues to be the largest investment category by both project count and CCBF investment. Local governments count on the CCBF's predictable and stable funding to ensure their residents can move efficiently.

Investment in the Community Energy Systems category increased substantially in 2022. Local governments are increasingly interested in upgrading their facilities to reduce both costs and emissions.

As noted in the 2021 Annual Report, UBCM anticipated that the Fire Halls investment category to grow in popularity substantially in 2022. This expectation was fully realized as there were 22 Fire Hall projects reported in 2022, totalling roughly \$3.4 Million in CCBF spending.

| Outcome | Output | Projects | CCBF Investment | Total Project Cost |
|---|--------|----------|-----------------|---------------------------|
| New and upgraded roads (kilometers) | 112 | 74 | \$ 20,475,104 | \$91,705,277 |
| New and upgraded sidewalks (kilometers) | 8 | 19 | \$ 2,169,951 | \$5,068,780 |
| Multi-use Pathway (kilometers) | 4 | 6 | \$ 1,054,812 | \$7,724,739 |
| Bridges (#) | 17 | 7 | \$ 3,402,544 | \$15,910,559 |
| New or Replaced streetlights (#) | 107 | 3 | \$ 465,708 | \$467,358 |
| | | 109 | \$ 27,568,119 | \$120,876,713 |



Project Profile: City of Vernon

Double Roundabout at 39th Ave and the 29th/30th Street Transportation Corridor

In 2022, Vernon celebrated the completion of a major north-south transportation corridor project that spans more than 20 city blocks and required over a decade of work and planning. A \$2.3 million Canada Community-Building Fund contribution was invested in a new double roundabout at a busy intersection where 39th Avenue bisects the transportation corridor. The new transportation corridor means people can walk or cycle from the north end of town, through the city centre to Polson Park, and connect to the Okanagan Rail Trail, entirely on separated pathways.

This phase of the project included an upgraded railway crossing; new street lighting; upgraded and relocated watermains, storm drains, sewer pipes, and utilities; 8,400 square metres of new road; 1,500 square metres of a new multi-use pathway; 1,400 square metres of new sidewalks, curbs, and gutters; landscaping; benches, and more.



City of Vernon / Double Roundabout at 39th Ave and the 29th/30th Street Transportation Corridor



Project Profile: District of Sicamous

Solsqua-Sicamous Bridge Replacement

Households in the northern end of the District of Sicamous are separated from the downtown core by the beautiful Eagle River, crossed by a single bridge. A \$4.5 million investment from the Canada Community-Building Fund allowed Sicamous to replace the Solsqua-Sicamous Bridge with a new two-lane bridge with a separate sidewalk, and the related civil, utility and environmental work.



District of Sicamous / Solsqua-Sicamous Bridge Replacement

Public Transit

This section covers CCBF in BC investment in Public Transportation through the Community Works and Strategic Priorities Funding streams. Local governments continue to commit relatively small amounts of CCBF funding towards public transit through these funding streams annually, as transit authorities such as BC Transit and TransLink own the majority of public transportation assets in BC For this reason, the majority of program outcomes related to public transportation are achieved through the Greater Vancouver Regional Fund program stream. A full report of the GVRF is found beginning on page 21 of this report.

Investment in public transit by local governments is crucial for fostering connected communities Improved public transportation systems not only alleviate traffic congestion and reduce air pollution but also enhance overall accessibility, connecting residents to employment opportunities and essential services. In 2022, the majority of public transit CWF funding was leveraged to improve transit shelters and transit exchanges.

In 2022, 4 public transit infrastructure projects were completed and reported the following results:

| Outcome | Projects | CCBF Investment | Total Project Cost |
|---|----------|-----------------|--------------------|
| Upgrade or construction of public transit infrastructure assets | 4 | \$90,946 | \$217,758 |
| | 4 | \$90,946 | \$217,758 |

Recreation and Sport

In 2022, 66 local governments reported 239 recreation and sport infrastructure projects that utilized over \$33.1 million in CCBF funding. These projects had a total project cost exceeding \$282.2 million.

Since this investment category's creation in 2014, UBCM has observed a consistent increase in project count and investment. Local governments frequently communicate the substantial benefits of this investment category.

In 2022, 111 recreation and sport projects were completed and reported the following results:

| Outcome | Output | Projects | CCBF Investment | Total Project Cost |
|---|--------|----------|-----------------|---------------------------|
| New or Upgraded Facilities (#) | 53 | 54 | \$ 11,546,268 | \$ 101,062,246 |
| Fitness Trail or Bike Path (kilometers) | 18 | 11 | \$ 1,092,052 | \$ 1,818,136 |
| New of upgraded public parks (#) | 46 | 46 | \$ 4,185,744 | \$ 10,405,731 |
| | | 111 | \$ 16,824,064 | \$ 113,286,113 |



Project Profile: City of Campbell River

Sportsplex Rehabilitation and Expansion at Willow Point Park

Campbell River's main recreational and community facility, the Sportsplex at Willow Point Park, was built in 1993 and was badly in need of upgrades. With a \$1.95 million investment from the Canada Community-Building Fund, the city replaced the roof and all rooftop air units and exhaust fans, installed new windows, and repaired large sections of the building envelope.

The multi-use facility houses racquetball and squash courts, a weight room, a large gymnasium, activity rooms, a kitchen, office space, and change and washroom facilities. It also supports outdoor activities at Willow Point Park where the Sportsplex is located, including baseball, tennis, disc golf, skateboarding, a splash park, beach volleyball, basketball, bocce ball, and more.



City of Campbell River / Sportsplex Rehabilitation and Expansion at Willow Point Park

Project Profile: City of Chilliwack

Synthetic Turf Field

In the growing community of Chilliwack, a new elementary school in the Vedder neighbourhood has also become a sports hub for the neighbourhood thanks to the new artificial turf playing field. Chilliwack invested \$2.75 million from the Canada Community-Building Fund and partnered with the local school district to cover the remaining costs. The artificial field is available for community teams to rent outside of school use.



City of Chilliwack / Synthetic Turf Field

Wastewater and Stormwater

In 2022, 41 local governments reported 74 Wastewater and Stormwater projects, utilizing more than \$14.7 million in CCBF funding. These projects represent a total project cost of over \$116.2 million.

Many local governments reported projects that upgraded stormwater infrastructure in expectation of future storm events. The upgrades will decrease the likelihood of flooding and prevent erosion.

In 2022, 38 wastewater and stormwater projects were completed and reported the following results:

| Outcome | Output | Projects | CCBF I | nvestment | Total P | roject Cost |
|------------------------------------|--------|----------|--------|-----------|---------|-------------|
| New or Replaced Wastewater Pipe | | | | | | |
| (meters) | 1492 | 13 | \$ | 2,238,829 | \$ | 3,666,669 |
| Wastewater Management Facility (#) | 10 | 10 | \$ | 933,182 | \$ | 1,608,993 |
| Increased Access to Wastewater | | | | | | |
| Treatment (project #) | N/A | 1 | \$ | 14,832 | \$ | 100,000 |
| Increase in Volume of Wastewater | | | | | | |
| Treated (project #) | N/A | 6 | \$ | 408,504 | \$ | 1,936,512 |
| Mitigation/Rip-rap (#) | 8 | 8 | \$ | 1,518,057 | \$ | 3,914,060 |
| | | 38 | \$ | 5,113,404 | \$ | 11,226,234 |



Project Profile: Regional District of Okanagan-Similkameen

Okanagan Falls Constructed Wetland

The Okanagan Falls Wastewater Treatment Plant removes as many contaminants as it can, but some amount of nitrogen, phosphorous, and other contaminants are inevitably discharged into the Okanagan River. To curb the level of contaminants released, the Regional District of Okanagan-Similkameen designed a "polishing wetland" planted with cattail to naturally sequester contaminants before the discharged water reaches the river. With a \$361,912 investment from the Canada Community-Building Fund and additional funding from other sources, the regional district constructed the wetland, planted cattail, and supported the vegetation for two years until it was established.

By June 2022, water quality testing showed a 32% decrease in phosphorus and nitrogen reaching the Okanagan River, compared to the treated effluent from the treatment plan.



Regional District of Okanagan-Similkameen / Okanagan Falls Constructed Wetland



Drinking Water

In 2022, 37 local governments reported on 86 projects drinking water projects, which utilized over \$9.7 million in CCBF funding. These projects had a total project cost exceeding \$54 million. There has been a steady increase in the number of projects and total investment in drinking water infrastructure over the previous reporting periods.

Projects that upgraded ageing watermain infrastructure were numerous in 2022. Watermain upgrades benefit residents in many ways, including: improved water quality, enhanced system reliability, increased water pressure, and improved water conservation.

In 2022, 35 drinking water projects were completed and reported the following results:

| Outcome | Output | Projects | CCBF | Investment | Total | Project Cost |
|------------------------------------|--------|----------|------|------------|-------|---------------------|
| Water Lines (meters) | 6319 | 12 | \$ | 3,103,637 | \$ | 11,873,890 |
| Increased access to drinking water | N/A | 7 | \$ | 1,290,351 | \$ | 14,121,736 |
| Improved drinking water treatment | | | | | | |
| systems (liters/day) | N/A | 16 | \$ | 1,062,400 | \$ | 3,334,819 |
| | | 35 | \$ | 5,456,388 | \$ | 29,330,445 |


Project Profile: District of Peachland

Trepanier Creek Interconnect

Peachland completed a new \$24 million water treatment plant in 2021 which significantly reduced the number of boil water advisories for residents. This Trepanier Creek Interconnect, built with the support of a \$4.9 million investment from the Canada Community-Building Fund, allowed the extension of filtered water to be distributed to the final unserviced area of Peachland residents.



District of Peachland / Trepanier Creek Interconnect



District of Peachland / Trepanier Creek Interconnect



District of Peachland / Trepanier Creek Interconnect



Solid Waste

In 2022, 12 local governments reported 21 solid waste projects, utilizing over \$6 million in CCBF funding. The total cost of these projects exceeds \$29 million and will benefit more than 1.1 million people. This is a notable increase from 2021.

Many of the solid waste projects reported in 2022 involved the creation or upgrade of compost facilities. Compost facilities help divert significant amounts of waste from landfills, extending their lifespan and reducing the environmental impact of landfill disposal.

In 2022, 6 solid waste projects were completed and reported the following results:

| Outcome | Projects | CCBF Investment | Total Project Cost |
|---------------------------------------|----------|-----------------|--------------------|
| Solid Waste Collection Infrastructure | 6 | \$ 1,843,855 | \$ 5,534,482 |
| | 6 | \$ 1,843,855 | \$ 5,534,482 |

Project Profile: Resort Municipality of Whistler

Composter Capacity Upgrade and Natural Heat Exchange

The Whistler Composter processes all of the biosolids from Whistler's wastewater treatment plant, as well as biosolids from neighbouring municipalities. The system uses woodchips to compost biosolids into a safe soil amendment available for local landscapers and homeowners for use in gardens. With a growing number of people visiting Whistler, the composter capacity was stretched. With a \$1,490,245 investment from the Canada Community-Building Fund, Whistler was able to increase the amount of biosolids it can treat by building a woodchip storage facility that can maintain the moisture level needed for optimal composting.

At the same time, Whistler designed and built a heat exchange ventilation system, and is now using natural heat generated by the composting process to heat their workstations. Before this, they had been using propane to keep those same workstations warm. This will reduce greenhouse gas emissions by an estimated 25-35 tonnes a year.





Resort Municipality of Whistler / Composter Capacity Upgrade and Natural Heat Exchange



Community Energy Systems

In 2022, 26 local governments undertook 47 Community Energy Systems projects, spending over \$6.7 million on projects worth \$26.8 million.

Projects that decrease energy consumption continue to be extremely popular with local government in BC. In 2022, many local governments reported on projects that upgraded streetlights from traditional high-pressure sodium lamps to LED bulbs. LED streetlights are far more energy efficient, have a longer lifespan, and have better light distribution than high-pressure sodium.

In 2022, 24 community energy systems projects were completed and reported the following results:

| Outcome | Projects | CCBF Investment | | Total P | roject Cost |
|-----------------------------------|----------|-----------------|---------|---------|-------------|
| Increased clean energy production | 4 | \$ | 119,688 | \$ | 187,802 |
| Decrease in energy consumption | 20 | \$ | 868,756 | \$ | 2,218,185 |
| | 24 | \$ | 988,444 | \$ | 2,405,988 |



Project Profile: District of Squamish

Brennan Park Arena Dehumidifier Replacement

The much-loved Brennan Park Arena badly needed new dehumidifiers to maintain air quality inside the arena. With a \$213,233 investment from the Canada Community-Building Fund, Squamish was able to switch out three old fossil-fuel-powered dehumidifiers and install four new electric dehumidifiers. The project also included upgraded control programming and a waste heat recovery package. Squamish estimates they have reduced greenhouse gas emissions by 500kg a year.



District of Squamish / Brennan Park Arena Dehumidifier Replacement



Cultural and Tourism Infrastructure

In 2022, 33 local governments reported 48 cultural and tourism infrastructure projects, utilizing 4.9 million in CCBF funding, for a total cost of \$27.5 million.

This is a growing investment category. Community Hall upgrades were particularly popular projects in 2022. Community Halls are critical gathering spaces for community-building, especially in small and remote municipalities.

In 2022, 24 cultural and tourism infrastructure projects were completed and reported the following results:

| Outcome | Projects | CCBF Investment | Total Project Cost |
|-----------------------|----------|-----------------|---------------------------|
| Community and Culture | 21 | \$ 3,362,702 | \$ 15,368,680 |
| Tourism | 3 | \$ 270,152 | \$ 721,945 |
| | 24 | \$ 3,632,854 | \$ 16,090,625 |



Regional District of Central Kootenay / Trail to Nelson Fibre Transport Expansion in the Columbia Basin



Project Profile: Town of Port McNeill

Municipal Dock and Ramp Replacement

Port McNeill is the 'Gateway Community to the Broughton Archipelago' on northern Vancouver Island. Its harbour hosts a BC Ferries dock, Department of Fisheries and Oceans Small Craft Harbours, the municipal harbour, and a private marina. With a \$779,000 investment from the Canada Community-Building Fund, the Town replaced the access ramp and the first extension of the main dock. The new dock has a fish cleaning station with water lines and can accommodate more boat moorage to match increasing demand.



Town of Port McNeill / Municipal Dock and Ramp Replacement



Project Profile: Regional District of Kootenay Boundary

Community of Rock Creek Visitor Information Centre Development

Rock Creek is a small community in Boundary Country in southeast BC that benefits from a lot of tourism, lacked a tourism centre. A \$220,000 investment from Canada Community-Building Fund helped the Regional District of Kootenay Boundary to purchase a building to become the region's visitor information and servicing centre. The centre hosts electric vehicle charging stations, a business centre, high-speed Wi-Fi, meeting rooms, and a display of local artwork.



Regional District of Kootenay Boundary / Community of Rock Creek Visitor Information Centre Development



Project Profile: City of Langford

Station Avenue Revitalization

Langford has been BC's fastest-growing city for several years in a row, and many of the new residents live in the newly developed downtown core. Running through the town is a decommissioned railway, which Langford has now turned into a community gathering space. With a \$2 million investment from the Canada Community-Building Fund, what used to be a gravel patch beside an old station is now a vibrant urban centre, filled with small business 'incubators' spaces, an event stage, art installations and more.



City of Langford / Station Avenue Revitalization



City of Langford / Station Avenue Revitalization

Additional Investment Categories

The remaining 5% of infrastructure projects reported in 2022 are comprised of a variety of broadband connectivity, brownfield redevelopment, disaster mitigation, fire halls and fire stations, and regional and local airport infrastructure projects. Similar to other categories added under the 2014 agreement, investment in these categories is concentrated in rural areas of the province, where a small amount of CCBF investment can make a big impact in a community.

Fire halls and fire station infrastructure continue to be an extremely popular investment category for local governments. Upgrading fire station infrastructure offers a wide range of benefits that improve public safety, support firefighters, and contribute to the overall well-being and resilience of the community. These improvements can lead to faster and more effective emergency responses, potentially saving lives and protecting property.

| Outcome | Projects | CCBF II | nvestment | Total Project Cost |
|------------------------------|----------|---------|-----------|--------------------|
| Broadband Connectivity | 7 | \$ | 841,173 | \$ 2,467,423 |
| Brownfield Redevelopment | 0 | \$ | - | \$ - |
| Disaster Mitigation | 3 | \$ | 962,869 | \$ 6,680,750 |
| Fire Halls and Fire Stations | 6 | \$ | 372,666 | \$ 10,904,719 |
| Regional and Local Airports | 4 | \$ | 142,789 | \$ 5,914,238 |
| | 20 | \$ | 2,319,497 | \$ 25,967,130 |

Project Profile: Regional District of Central Kootenay

Broadband Connectivity in the Regional District of Central Kootenay

The Regional District of Central Kootenay has been working hard to close the connectivity gap throughout its regions. Investment from the Canada Community-Building Fund helped complete projects in three areas.

1. Trail to Nelson Fibre Transport Expansion in the Columbia Basin

This project, with a \$400,000 investment consists of expanding fibre optic network expansion by 60 kilometres from Fruitvale to Nelson, connecting the communities of Erie, Hall, Meadows, Park Siding and Ymir. The new infrastructure will allow residents of those communities, plus Porto Rico, Ross Spur, and Salmo, to access enhanced services from internet service providers.

2. Boosting Internet Connectivity in the Creston Valley

An investment of \$128,900 from CCBF transformed the connectivity landscape of an entire economic development corridor of the Regional District of Central Kootenay. Communities of Glenlily, Huscroft, Kingsgate, Kitchener, Kuskonook, Moyie, Sanca, West Creston, and Yahk now meet the CRTC Universal Service Objective and Quality of Service standards.

3. North Kootenay Lake Broadband Fibre Backhaul and Last Mile Infrastructure

The rural area of North Kootenay Lake is on the edge of internet connectivity that's available in other areas of the Kootenays. With a \$75,000 investment, the Regional District was able to install and connect subnetworks to its core network, giving these rural residents access to high-speed internet connectivity.



Capacity Building, Asset Management, Long-Term Infrastructure Planning and Integrated Community Sustainability Planning

54 local governments invested over \$4.75 million of CCBF funding in 105 projects. By envisioning the needs of populations, infrastructure demands, and environmental considerations, local governments can proactively shape strategic plans to ensure the well-being and prosperity of their communities over the years to come.

In 2022, 40 Capacity Building, Asset Management, Long-Term Infrastructure Planning and Integrated Community Sustainability Planning were completed and reported the following results:

| Output | Projects | CCBF Investment | Total Project Cost |
|---|----------|-----------------|--------------------|
| Asset Management Plans | 8 | \$335,155 | \$616,412 |
| Integrated Community Sustainability Plans | 11 | \$804,616 | \$1,109,521 |
| Long-Term Infrastructure Plans | 21 | \$737,964 | \$1,975,494 |
| | 40 | \$1,877,735 | \$3,701,427 |



TransLink / Community Shuttle Vehicle Purchase



Greater Vancouver Regional Fund

The Greater Vancouver Regional Fund program pools 95% of the allocation for Metro Vancouver its member municipalities for transportation projects that benefit the Metro Vancouver region. The program – the largest of the three CCBF programs in BC – will see over \$1.66 billion of federal funds transferred to TransLink over the 10-year term.

In 2022, the Metro Vancouver Board of Directors approved the transfer of over \$358 million for 188 trolley bus replacements – expected to be purchased in the following years. TransLink also reported spending nearly \$60 million in 2022 towards the purchase of conventional buses, hybrid buses, battery electric buses, handyDARTs, community shuttles, SkyTrain refurbishments, and transit centre infrastructure to support battery electric buses.

TransLink has provided the following 2022 investment update on some of the key GVRF projects:

| Project Description | Scope | Status |
|--|--|---|
| 2021 Community Shuttle Vehicle Purchase - Replacement | Procure 62 community shuttles to retire vehicles that have reached the end of useful life and to modernize the vehicle fleet. | Project is in the final stages of completion. |
| 2021 HandyDART Vehicle Purchase - Replacement | Procure 42 HandyDART vehicles to retire vehicles that have reached the end of useful life and to modernize the HandyDART vehicle fleet. | Project delayed due to supply chain shortages and delays at the production facilities. The majority of vehicle deliveries were received throughout 2022 with the final deliveries completed in Q1 2023. |
| 2020 Double Decker Conventional Bus - Replacement | Procure 25 low floor diesel double decker buses to replace the existing high-floor highway coach fleet, which has reached the end of their useful life. | Acceptance of buses was delayed due to quality concerns and deficiency work. Buses arrived throughout 2022 with all deliveries completed as of Q2 2023. |
| 2020 Conventional Bus - Expansion | Procure 55 60' hybrid diesel-electric buses to allow implementation of two new B-Lines and 6 40' zero emission battery-electric buses to expand service. | Acceptance of buses was delayed due to quality concerns and deficiency work. Remaining buses are expected to be delivered throughout 2023 and 2024. |
| 2020 HandyDart Vehicle Purchase - Replacement | Procure 42 new HandyDART vehicles to retire existing vehicles that have reached the end of useful life. | Project is in the final stages of completion. |



Asset Management

During the term of the Agreement, local governments in BC are required to work to strengthen their asset management practices and capacity. Guided by BC's framework for sustainable service delivery (hyperlink framework to the resource here: <u>Asset Management for Sustainable Service Delivery: A BC Framework</u>. As part of this requirement under the Agreement, local governments are required to commit to asset management practices, and report on those activities, to remain eligible to receive Community Works Funds.

Phase 1 - In 2016 the 'Asset Management Baseline Survey' was launched. All local governments in BC responded to this survey and in 2017 the <u>Status of Asset Management</u> in <u>British Columbia – Results from the 2016 Asset Management Baseline Survey</u> shared back cumulative results from that survey.

Phase 2 - In 2017, the 'Asset Management Commitment Questionnaire' was included as part of the Annual Expenditure Report. The purpose of this questionnaire was for local governments to identify commitments and/or describe planned improvements that would move them forward with strengthening asset management practices and capacity by 2023.

Phase 3 - The final phase, as required to meet the 2014-2024 Agreement, involved the completion of a final baseline survey in 2022. The survey required the respondent to reflect on their baseline data (2016) and report out the current status of asset management within their organization. To demonstrate improvements in asset management, UBCM used the phase 3 data do complete a comparative analysis of the 2016/2022 survey responses. The 2022 Status of Asset Management in British Columbia Report is now available.

Key observations from the 2022 Report include;

- Over 50% of local governments have developed formal asset management processes. This is an increase of 24% since 2016.
- 49% of local governments have developed an asset management strategy which is an increase of 19% since 2016. Of those, just under 50% reported integrating asset management activities and long-term financial plans, over 25% have developed asset management policies and over 66% have developed at least one asset management plan.
- Assessing and integrating level of service and risk remains a challenge.



Asset Management

To support local governments in their efforts to improve asset management practices and capacity, UBCM has continued to work with, and support, the activities of <u>Asset Management BC</u> (AMBC). AMBC has been providing BC local governments with tools, training and other resources, including an annual conference held in Richmond, BC. Through the work of Asset Management BC and the financial support of the various funding programs, BC local governments have been very active in strengthening their respective asset management practices and capacity.

Moving forward, UBCM, in partnership with the Ministry of Municipal Affairs, is actively assessing and developing asset management requirements to include in a renewed 2024-2034 Canada Community Building Fund Agreement. It is anticipated that new asset management requirements will support BC local governments in both strengthening current and building additional asset management capacity that will in turn, support the delivery of sustainable services in each local government.



Local Government Outreach

In 2022, UBCM held a series of regional workshops across the province providing local government staff with an update on the CCBF funding programs – including the 2022 Strategic Priorities Fund intake – along with current trends in Asset Management.

The half-day workshops were held in the following communities:

Parksville: May 25
Victoria: May 26
Cranbrook: June 8
Kelowna: June 9

Prince George: June 15

• Richmond: July 5

UBCM staff also attended the following conferences and conventions:

- Canadian Network of Asset Managers Conference: May 2-5
- Government Finance Officers Association of BC Conference: June 1-3
- UBCM Convention: September 12-16
- Asset Management BC Conference: November 2-3



City of Vernon / Double Roundabout at 39th Ave and the 29th/30th Street Transportation Corridor



Recipient-led Communications

BC's local governments proactively communicated the benefits of the Canada Community-Building Fund throughout 2022. Recipients primarily used news releases to share information on CCBF investments, with additional support from local social media accounts. News releases are often picked up on by local news media, helping to further amplify the information.

CCBF communication in BC continues to rely on the coordinated involvement of the federal and provincial governments, and UBCM through recipient-led communications. Infrastructure Canada has maintained its proactive social media approach to local events and news releases and is supported in this through resources provided by recipients in advance of formal communications.

UBCM is directly involved with recipients as they plan and deliver CCBF communications. UBCM also reaches out to recipients to strengthen local communications practices in relation to signage and news releases. UBCM continues to enhance recipient communications through its dedicated Facebook and LinkedIn accounts.

| Recipient | Project | Communication Approach |
|--|---------------------------------------|---------------------------|
| Alberni-Clayoquot Regional District | Sort'n'Go Waste Collection | News release |
| Regional District of Buckley-Nechako | Omineca Ski Club lighted trail | News release |
| Capital Regional District | Multiple Projects | Roll up news release |
| Chilliwack | Multiple Projects | Roll up news release |
| Coquitlam | Public WiFi | News release |
| Kelowna | Active transportation corridors | News release |
| Nanaimo | Complete street upgrade | News release |
| Prince George | Beach volleyball courts | News release |
| Prince Rupert | Solid waste pick-up program | News release |
| Regional District of Okanagan-Similkameen | Wetland at wastewater treatment plant | News release |
| Saanich | Shelbourne St upgrades | News release |
| Sidney | Multiple Projects | Roll up news release |



Communications and Signage

Since UCBM began tracking project signage data in 2019, CCBF recipients in British Columbia have steadily increased the number of signs installed each year. Between 2021 and 2022, the number of signs installed on projects increased by 43% while social media posts related to CCBF projects increased 32% in the same time period. This is a result of UBCM encouraging CCBF recipients to increase their social media presence and to install signs in visible and reasonable locations through annual meetings and communications.

| Output | Total Number | Local Governments Reporting |
|------------------------------------|---------------------|-----------------------------|
| Official CCBF Signage Installed | 147 | 55 |
| Official CCBF Social Media Release | 99 | 23 |



Town of Oliver / Station Street Rehabilitation



Unspent Funds Survey

Since the CCBF program began in 2005, UBCM has transferred over \$1.6 billion dollars of Community Works Funds to recipients who, in turn, have expended nearly \$1.1 billion of this funding over 18-years of program activity. This accounts for nearly 70% of CWF funding received by ultimate recipients.

A critical facet of the CCBF program remains the ability of recipients to utilize the funds in accordance with local priorities and timelines. For this reason, on average, recipients have banked roughly 30% of CWF funds received over the duration of the program.

As part of the 2022 CCBF reporting requirements, UBCM continued to survey recipients on the status of unspent Community Works Funds which, has decreased but, remains valued at more than \$523 million, as of December 31, 2022. Our survey found that 86% of this amount is committed to projects found within existing long-term capital plans.

In 2023, recipients will receive their final CWF payments of the current CCBF Agreement, amounting to over \$119 million. Local governments indicated that 76% of the 2023 CWF allocation is committed to projects found within existing long-term infrastructure or capital plans, as of December 31, 2022.

In total, existing unspent CWF funds and 2023 allocations amount to almost \$643 million of CCBF funding. Local governments responded that, by March 31, 2024, 95% of this amount will be committed to projects found within existing long-term infrastructure or capital plans through annual budgeting processes.

Additionally, 100% of funds held by TransLink under the Greater Vancouver Regional Fund program are committed to projects that are planned to be completed over the next five years, a total value of \$814.8 million in CCBF funds. Uncommitted GVRF funds total \$163 million and include the 2023 program allocation.

The complete results of the survey are found on the following page.



Unspent Funds Survey

1. As of December 31, 2022, are the unspent funds in your CWF account targeted for a proposed project or identified for spending in an existing long-term capital plan by March 31, 2024?

Unspent funds in CWF accounts, as of December 31, 2022 = \$523,193,285

| Answer | Local Governments Reporting | Dollar Amount |
|--------|------------------------------------|----------------------|
| Yes | 141 | \$448,746,826 |
| No | 47 | \$74,446,459 |

2. As of December 31, 2022, are projected future Community Works Fund payments (2023) targeted for a proposed project or identified for spending in an existing long-term capital plan by March 31, 2024?

The Community Works Fund Allocation for 2023/24 is \$119,721,730

| Answer | Local Governments Reporting | Dollar Amount |
|--------|------------------------------------|----------------------|
| Yes | 137 | \$90,770,950 |
| No | 51 | \$28,950,780 |

3. Confirm that as of March 31, 2024 all unspent Community Work Funds will be expended on, or committed to future/ongoing projects?

Potential unspent / uncommitted CWF funds held by recipients as of March 31, 2024 - \$642,915,015

| Answer | Local Governments Reporting | Dollar Amount |
|--------|------------------------------------|----------------------|
| Yes | 156 | \$607,934,476 |
| No | 32 | \$34,980,539 |

4. Confirm that as of March 31, 2024 all funds transferred and allocated to the GVRF program during the current CCBF Agreement are committed to future/ongoing projects?

| | Dollar Amount |
|--|---------------|
| Unspent funds held by TransLink, as of December 31, 2022 | \$814,811,170 |
| 2023 Greater Vancouver Regional Fund Allocation | \$163,059,799 |

By end of the current CCBF Agreement, the potential unspent funds for the GVRF program are valued at over \$977.8 million. 83% of this funding is committed to be spent by 2029 and TransLink has indicated that the remaining 17% could be committed to projects that are part of the transit authority's long-term capital plan by March 31, 2024.



| UBCM | | | | | |
|------------------------------------|---------------------------------------|----------------------------|--|--|--|
| 2 | January 1, 2022 to December 31, 2022* | Cumulative Date of Signing | | | |
| Opening Balance of Unspent Funding | 666,936,000.00 | | | | |
| Received from Canada | 293,163,000.00 | 3,026,659,000.00 | | | |
| Interest Earned | 7,996,000.00 | 38,380,000.00 | | | |
| Administrative Cost | 1,015,000.00 | 8,613,000.00 | | | |
| Transferred to Ultimate Recipients | 489,722,000.00 | 2,904,470,000.00 | | | |
| Closing Balance of Unspent Funds | 477,358,000.00 | | | | |
| *rounded | • | | | | |

ULTIMATE RECIPIENTS IN AGGREGATE

| | January 1, 2022 to December 31, 2022 | Cumulative Date of Signing |
|------------------------------------|--------------------------------------|-----------------------------------|
| Opening Balance of Unspent Funding | 1,048,907,312.00 | |
| Received from UBCM | 489,722,349.00 | 2,904,469,821.00 |
| Interest Earned | 25,321,237.00 | 110,841,668.00 |
| Spent on Eligible Projects** | 225,282,342.00 | 2,193,190,817.00 |
| Closing Balance of Unspent Funding | 1,338,668,556.00 | |

see tab for footnotes

Annual Expenditure Report – Canada Community-Building Fund Receipts and Disbursements (Express in thousands of dollars)

UNION OF BRITISH COLUMBIA MUNICIPALITIES

And Independent Auditor's Report thereon

Year ended December 31, 2022



KPMG LLP PO Box 10426 777 Dunsmuir Street Vancouver BC V7Y 1K3 Canada Telephone (604) 691-3000 Fax (604) 691-3031

INDEPENDENT AUDITOR'S REPORT

To the President's Committee of Union of British Columbia Municipalities

Opinion

We have audited the Annual Expenditure Report - Canada Community-Building Fund Receipts and Disbursements of Union of British Columbia Municipalities (the "Entity"), which comprise:

- the schedule of Canada Community-Building Fund receipts and disbursements for the year ended December 31, 2022
- and notes to the annual expenditure report, including a summary of significant accounting policies (hereinafter referred to as the "Annual Expenditure Report").

In our opinion, the accompanying Annual Expenditure Report for the year ended December 31, 2022 of the Entity is prepared, in all material respects, in accordance with the financial reporting framework described in Note 2 to the Annual Expenditure Report.

Basis of Opinion

We conducted our audit in accordance with Canadian generally accepted auditing standards. Our responsibilities under those standards are further described in the "Auditor's Responsibilities for the Audit of the Annual Expenditure Report" section of our auditor's report.

We are independent of the Entity in accordance with the ethical requirements that are relevant to our audit of the Annual Expenditure Report in Canada and we have fulfilled our other ethical responsibilities in accordance with these requirements.

We believe that the audit evidence we have obtained is sufficient and appropriate to provide a basis for our opinion.

Emphasis of Matter - Financial Reporting Framework

We draw attention to Note 2 in the Annual Expenditure Report, which describes the applicable financial reporting framework and purpose of the Annual Expenditure Report.

As a result, the Annual Expenditure Report may not be suitable for another purpose.

Our opinion is not modified in respect to this matter.

Responsibilities of Management and Those Charged with Governance for the Annual Expenditure Report

Management is responsible for the preparation of the Annual Expenditure Report in accordance with the financial reporting framework described in Note 2 in the Annual Expenditure Report; this includes determining that the applicable financial reporting framework is an acceptable basis for the preparation of the Annual Expenditure Report in the circumstances, and for such internal control as management determines is necessary to enable the preparation of an Annual Expenditure Report that is free from material misstatement, whether due to fraud or error.

Those charged with governance are responsible for overseeing the Entity's financial reporting process.

Auditor's Responsibilities for the Audit of the Annual Expenditure Report

Our objectives are to obtain reasonable assurance about whether the Annual Expenditure Report as a whole is free from material misstatement, whether due to fraud or error, and to issue an auditor's report that includes our opinion.

Reasonable assurance is a high level of assurance, but is not a guarantee that an audit conducted in accordance with Canadian generally accepted auditing standards will always detect a material misstatement when it exists.

Misstatements can arise from fraud or error and are considered material if, individually or in the aggregate, they could reasonably be expected to influence the economic decisions of users taken on the basis of the Annual Expenditure Report.

As part of an audit in accordance with Canadian generally accepted auditing standards, we exercise professional judgment and maintain professional skepticism throughout the audit.

We also:

 Identify and assess the risks of material misstatement of the Annual Expenditure Report, whether due to fraud or error, design and perform audit procedures responsive to those risks, and obtain audit evidence that is sufficient and appropriate to provide a basis for our opinion.

The risk of not detecting a material misstatement resulting from fraud is higher than for one resulting from error, as fraud may involve collusion, forgery, intentional omissions, misrepresentations, or the override of internal control.

- Obtain an understanding of internal control relevant to the audit in order to design audit procedures that are appropriate in the circumstances, but not for the purpose of expressing an opinion on the effectiveness of the Entity's internal control.
- Evaluate the appropriateness of accounting policies used and the reasonableness of accounting estimates and related disclosures made by management.
- Communicate with those charged with governance regarding, among other matters, the planned scope and timing of the audit and significant audit findings, including any significant deficiencies in internal control that we identify during our audit.

Chartered Professional Accountants

Vancouver, Canada July 14, 2023

KPMG LLP

UNION OF BRITISH COLUMBIA MUNICIPALITIES

Schedule of Canada Community-Building Fund Receipts and Disbursements (Expressed in thousands of dollars)

Year ended December 31, 2022

| | Cumulative from September 19, 2005 to December 31, 2021 | Period from January 1, 2022 to December 31, 2022 | Cumulative from September 19, 2005 to December 31, 2022 |
|---|---|--|---|
| Opening Balance of Unspent Funds | \$ - | \$ 666,936 | \$ - |
| Received from Canada | 4,371,883 | 293,163 | 4,665,046 |
| Investment Income | 45,978 | 7,996 | 53,974 |
| Sub-Total (total available for transfer and spending) | 4,417,861 | 968,095 | 4,719,020 |
| Transferred to Eligible Recipients | 3,738,489 | 489,722 | 4,228,211 |
| Spent on Administration Costs | 12,436 | 1,015 | 13,451 |
| Sub-Total (total transfer and spending) | 3,750,925 | 490,737 | 4,241,662 |
| Closing Balance of Unspent Funds | \$ 666,936 | \$ 477,358 | \$ 477,358 |

See accompanying notes to the Annual Expenditure Report – Canada Community-Building Funds Receipts and Disbursements.

UNION OF BRITISH COLUMBIA MUNICIPALITIES

Notes to Annual Expenditure Report - Canada Community-Building Fund Receipts and Disbursements

Year ended December 31, 2022

1. Background:

On September 19, 2005, Union of British Columbia Municipalities ("UBCM"), the Government of Canada ("Canada") and the Province of British Columbia (the "Province") entered into the Agreement on the Transfer of Federal Gas Tax Revenues under the New Deal for Cities and Communities 2005 - 2015 (the "First Agreement"). The First Agreement was focused on achieving three environmental sustainability outcomes: reduced greenhouse gas emissions, cleaner water and cleaner air with reliable and predictable funding. The First Agreement resulted in contributions of \$635,599,000 to local governments and other eligible recipients in British Columbia from 2005/2006 to 2009/2010 through three delivery mechanisms: a Community Works Fund, a Strategic Priorities Fund and an Innovations Fund (collectively the "Canada Community-Building Fund"). On March 17, 2008, the First Agreement was amended to provide additional contributions of \$1,002,788,000 from 2011/2012 to 2013/2014.

The First Agreement provided funding for local governments and other eligible recipients in British Columbia for a variety of capital and planning projects. Eligible project categories included:

- (a) Public transit;
- (b) Community energy systems;
- (c) Solid waste management;
- (d) Water and wastewater; and
- (e) Capacity building.

Effective April 1, 2014, UBCM, Canada and the Province entered into the Administrative Agreement on the Canada Community-Building Fund in British Columbia (the "Agreement"). The First Agreement was terminated as of April 1, 2014, and the Canada Community-Building Fund was transitioned from the First Agreement to the Agreement. The Agreement builds on the First Agreement, and is focused on helping communities build and revitalize public infrastructure that supports national objectives of productivity and economic growth, a clean environment and strong cities and communities. The Agreement is effective until March 31, 2024.

UBCM administered the funding under both the First Agreement and the Agreement, and was responsible for reporting to Canada and the Province on the use of funding and outcomes achieved in accordance with the terms of the First Agreement and the Agreement.

UNION OF BRITISH COLUMBIA MUNICIPALITIES

Notes to Annual Expenditure Report - Canada Community-Building Fund Receipts and Disbursements (continued)

Year ended December 31, 2022

1. Background (continued):

Under the Agreement, the Canada Community-Building Fund continues to provide funding for local governments and other eligible recipients in British Columbia for a variety of capital and planning projects. In addition to the eligible project categories under the First Agreement, the Agreement includes the following eligible project categories:

- (a) Local roads and bridges,
- (b) Highways,
- (c) Short-sea shipping,
- (d) Short-line rail,
- (e) Regional and local airports,
- (f) Broadband connectivity,
- (g) Drinking water,
- (h) Brownfield redevelopment,

As of June 29, 2021, the Gas Tax Fund was renamed the Canada Community-Building Fund ("CCBF").

2. Basis of accounting:

The Annual Expenditure Report - Canada Community-Building Fund Receipts and Disbursements of UBCM (the "Annual Expenditure Report") has been prepared in accordance with the following recognition and measurement principles:

- (a) amount received from Canada and amount transferred to eligible recipients are recognized and measured on a cash basis of accounting; and
- (b) investment income and amount spent on administration costs are recognized and measured on an accrual basis of accounting.

The Annual Expenditure Report is not prepared in accordance with the presentation principles or the presentation of all the financial statements and related note disclosures required for a complete set of financial statements.

The Annual Expenditure Report is prepared for UBCM to meet its obligations under Section 8 of Annex B and Section 1 of Schedule D of the Agreement. As a result, the Annual Expenditure Report may not be suitable for another purpose.

(i) Sport infrastructure,

- (j) Recreational infrastructure,
- (k) Cultural infrastructure,
- (I) Tourism infrastructure;
- (m) Disaster mitigation; and
- (n) Fire Hall.

| Abbotsford Joint Water Master Plan Update - Abbotsford (Capacity Butling) \$ 475,726 N N Abbotsford Joint Water Master Plan Update - Abbotsford (Capacity Butling) \$ 165 N N Abbotsford Fraser Highway Phase 1 Improvements (Capacity Butling) \$ 165 N N Abbotsford Asset Management (City-owned Bridges Project (2019) (Capacity Butling) \$ 6,649,397 N Abbotsford 2019 Sidewalk Program (City-owned Bridges Project (2019) (Capacity Butling) \$ 421,096 N N Abbotsford 2019 Sidewalk Program (City-owned Bridges Project (2019) (Capacity Butling) \$ 7,550 N N Abbotsford (City-wide Street Light Conversion Project (City City City City City City City City | Ultimate Recipient | Project Title | Investment Category | E | nde Spont | Completed |
|--|--------------------|---|---|-----|---------------------------------------|-----------|
| Abbotsford Joint Water Master Plan Update - Abbotsford Capacity Building - Long-Term Infrastructure Planning \$ 165 N Abbotsford Firaser Highrowy Phase 1 Improvements Local Roads Bridges, and Active Transportation \$ 6,649,397 N Abbotsford Asset Management - City-owned Bridges Project (2019) Capacity Building - Asset Management \$ 421,056 N A Abbotsford Vye Road Overpass - Construction Phase Local Roads Bridges, and Active Transportation \$ 7,550 N Abbotsford Vye Road Overpass - Construction Phase Local Roads Bridges, and Active Transportation \$ 8,769,145 N Abbotsford Cly-wide Street Light Conversion Project Community Energy Systems \$ 1,025,547 N Abbotsford Dolair Road of 104 yale Road - Not Traffic Signal Installation Local Roads, Bridges, and Active Transportation \$ 16,678 N Abbotsford Bridge Replacement - Campbell Road & Interprovincial Highway Local Roads, Bridges, and Active Transportation \$ 16,678 N Abbotsford Community Energy and Emissions inventory Modeling and Update Project Color Roads, Bridges, and Active Transportation \$ 16,098 N Abbotsford Fence Installation - Salton Road Pedestrian Overpass Local Roads, Bridges, and Active Transportation \$ 1,000 Y Abbotsford Fence Installation - Salton Road - Multi-Use Path Construction (Dawson Street to Local Roads, Bridges, and Active Transportation \$ 5,000 Y Abbotsford Bridge Betterments Project - Various Locations Local Roads, Bridges, and Active Transportation \$ 1,000 Y Abbotsford Centennial Outdoor Pool Update Representation Road Day Road - Multi-Use Path Construction (Dawson Street to Local Roads, Bridges, and Active Transportation \$ 272,231 Y Abbotsford Townline Wellfield Renewal Drinking Water \$ 2,000 N Y Abbotsford Townline Wellfield Renewal Drinking Water \$ 2,000 N Y Abbotsford McKee Road at McKee Drive - Traffic Signal Installation Local Roads, Bridges, and Active Transportation \$ 6,330 N N Abbotsford Baster Wellfield S- Drinking Water Project Drinking Water \$ 2,000 N N N N N N N N N N N N N N N N N N | | | | | | |
| Abbotsford Asset Management: City-owned Bridges Project (2019) Capacity Bulling. Asset Management S 421,056 N Abbotsford Asset Management: City-owned Bridges Project (2019) Capacity Bulling. Asset Management S 421,056 N Abbotsford Uye Road Overpass - Construction Phase Local Roads, Bridges, and Active Transportation S 8, 750.0 N Abbotsford Uye Road Overpass - Construction Phase Local Roads, Bridges, and Active Transportation S 8, 769.146 N Abbotsford City-wide Street Light Conversion Project Community Energy Systems S 1,025,547 N Abbotsford Delair Road of 10th Vale Road - Now Traffic Signal Installation Local Roads Ridges, and Active Transportation S 16,678 N Abbotsford Bridge Replacement - Campbell Road & Interprovincial Highway Local Roads Bridges, and Active Transportation S 16,678 N Abbotsford Community Energy and Emissions Inventory Modeling and Update Project Chabbotsford Fence Installation - Salon Road Podestian Overpass Community Energy Systems S 16,678 N Abbotsford Fence Installation - Salon Road Podestian Overpass Community Energy Systems S 16,678 N Abbotsford Fence Installation - Salon Road Podestian Overpass Community Energy Systems S 16,678 N Abbotsford Fence Installation - Salon Road Podestian Overpass Community Energy Systems S 16,678 N Abbotsford Fence Installation - Salon Road Podestian Overpass Community Energy Systems S 16,000 V Y Abbotsford Centennial Outdoor Pool Update Revision Community Energy Systems S 16,000 V Y Abbotsford Centennial Outdoor Pool Update Revision Systems S 16,000 V Y Abbotsford Energy Energy Systems S 16,000 V Y Abbotsford Energy Systems S 16,000 V Y Energy Systems Syste | | · · · · · · · · · · · · · · · · · · · | <u> </u> | т | | |
| Abbotsford Asset Management . City-owned Bridges Project (2019) Capacity Building - Asset Management \$ 421,056 N Abbotsford 2019 Sidewalk Program Local Roads, Bridges, and Active Transportation \$ 7,550 N Abbotsford Vye Road Overpass - Construction Phase Local Roads, Bridges, and Active Transportation \$ 8,789,146 N Abbotsford Clywide Street Light Conversion Project Community Energy Systems \$ 1,025,547 N Abbotsford Delair Road at Old Yale Road - New Traffic Signal Installation Local Roads, Bridges, and Active Transportation \$ 16,678 N Abbotsford Delair Road at Old Yale Road - New Traffic Signal Installation Coral Roads, Bridges, and Active Transportation \$ 1,678 N Abbotsford Community Energy and Emissions inventory Modeling and Update Project Local Roads, Bridges, and Active Transportation \$ 1,609 N Abbotsford Fence Installation - Salton Road Pedestrian Overpass Local Roads, Bridges, and Active Transportation \$ 1,600 N Y Abbotsford Fence Installation - Salton Road Pedestrian Overpass Local Roads, Bridges, and Active Transportation \$ 5,302 V Y Local Roads, Bridges, and Active Transportation \$ 5,302 V Y Local Roads, Bridges, and Active Transportation \$ 1,500 V Y Road Overpass Local Roads, Bridges, and Active Transportation \$ 1,500 V Y Road Overpass Local Roads, Bridges, and Active Transportation \$ 1,500 V Y Road Overpass Local Roads, Bridges, and Active Transportation \$ 1,500 V Y Road Overpass Local Roads, Bridges, and Active Transportation \$ 1,500 V Y Road Overpass Local Roads, Bridges, and Active Transportation \$ 1,500 V Y Road Overpass Local Roads, Bridges, and Active Transportation \$ 1,500 V Y Road Overpass Local Roads, Bridges, and Active Transportation \$ 1,500 V Y Road Overpass Road Road Road Road Road Road Road Road | | · | | | | |
| Abbotsford Vye Road Overpass - Construction Phase Local Roads, Bridges, and Active Transportation \$ 8,7550 N N Abbotsford Vye Road Overpass - Construction Phase Local Roads, Bridges, and Active Transportation \$ 8,789,145 N N Abbotsford City-wide Street Light Conversion Project Community Energy Systems \$ 1,025,547 N N Abbotsford Delair Road at Old Yale Road - New Traffic Signal Installation Local Roads, Bridges, and Active Transportation \$ 16,678 N Abbotsford Bridge Replacement - Campbell Road & Interprovincial Highway Local Roads, Bridges, and Active Transportation \$ 16,678 N Abbotsford Community Energy and Emissions Inventory Modeling and Update Project Abbotsford Fence Installation - Sattor Road Pedestrian Overpass Local Roads, Bridges, and Active Transportation \$ 16,000 Y Abbotsford Fence Installation - Sattor Road Pedestrian Overpass Local Roads, Bridges, and Active Transportation \$ 138,000 Y Sumas Mountain Road - Multi-Use Path Construction (Dawson Street to Farina Road) Local Roads, Bridges, and Active Transportation \$ 138,000 Y Sumas Mountain Road - Multi-Use Path Construction (Dawson Street to Farina Road) Local Roads, Bridges, and Active Transportation \$ 138,000 Y Sumas Mountain Road - Multi-Use Path Construction (Dawson Street to Farina Road) Local Roads, Bridges, and Active Transportation \$ 272,231 Y Abbotsford Gentennial Outdoor Pool Update Recreated Infrastructure Road Roads | | 0 , 1 | · | т - | | |
| Abbotsford Cirywide Street Light Conversion Project Community Energy Systems \$1,025,547 N. Abbotsford Cirywide Street Light Conversion Project Community Energy Systems \$1,025,547 N. Abbotsford Delair Road at Old Yale Road - New Traffic Signal Installation Local Roads, Bridges, and Active Transportation \$1,678 N. Abbotsford Community Energy and Emissions Inventory Modeling and Update Project Community Energy Systems \$1,000 N. Y. Abbotsford Community Energy and Emissions Inventory Modeling and Update Project Community Energy and Emissions Inventory Modeling and Update Project Community Energy and Emissions Inventory Modeling and Update Project Community Energy and Emissions Inventory Modeling and Update Project Community Energy and Emissions Inventory Modeling and Update Project Community Energy and Emissions Inventory Modeling and Update Project Community Energy and Emissions Inventory Modeling and Update Project Community Energy Systems (Community Energy Systems) Service Community Energy Systems (Community Community Energy Systems) Service Community | | | | т - | · · · · · · · · · · · · · · · · · · · | |
| Abbotsford City-wide Street Light Conversion Project Community Energy Systems \$ 1,025,547 N Abbotsford Delair Road at Old Yale Road - Now Traffic Signal Installation Local Roads, Bridges, and Active Transportation \$ 1,678 N Abbotsford Bridge Replacement - Campbell Road & Interprovincial Highway Local Roads, Bridges, and Active Transportation \$ 4,698 N Abbotsford Fence Installation Salton Road Predestrian Overpass Local Roads, Bridges, and Active Transportation \$ 5,302 Y Abbotsford Fence Installation Salton Road Predestrian Overpass Local Roads, Bridges, and Active Transportation \$ 5,302 Y Abbotsford Farina Road Multi-Use Path Construction (Dawson Street to Farina Road) Multi-Use Path Construction (Dawson Street to Farina Road) Abbotsford Bridge Betterments Project - Various Locations Local Roads, Bridges, and Active Transportation \$ 138,000 Y Abbotsford Contennial Outdoor Pool Update Recreational Infrastructure \$ 626,000 Y Abbotsford JAMES Plant Digester Room Air Handling Unit Wastewater \$ 77,209 N Abbotsford Tomonie Wellfielde Renewal Abbotsford Tomonie Wellfielde Renewal Drinking Water \$ 1,572,00 N Abbotsford Infrastructure Renewal - Marshall Wells Drinking Water \$ 1,543,42 N N Infrastructure Renewal - Marshall Wells Drinking Water \$ 2,032 N N Abbotsford George Ferguson Way at Babion Street - Traffic Signal Upgrade Local Roads, Bridges, and Active Transportation \$ 7,994 N N Abbotsford Eastern Wellfields - Drinking Water Insulation Scale Roads, Bridges, and Active Transportation \$ 7,994 N N Abbotsford Eastern Wellfields - Drinking Water Project Drinking Water \$ 1,367,007 N N Abbotsford Storm Culvert Revisitazion - Various Locations Wastewater \$ 1,367,007 N N Abbotsford Michael Project Drinking Water State Management \$ 1,367,007 N N Abbotsford Michael Repression and Retrofit Local Roads, Bridges, and Active Transportation \$ 1,367,007 N N Abbotsford Michael Project Drinking Water \$ 1,367,007 N N Abbotsford Drinking Water Advanced Metering Infrastructure - Replacement and Licensing (Water Metering) Drinking Water | | <u> </u> | | т - | · | |
| Abbotsford Belair Road at Old Yale Road - New Traffic Signal Installation Local Roads, Bridges, and Active Transportation \$ 16,678 N Abbotsford Bridge Replacement - Campbell Road & Interprovincial Highway Local Roads, Bridges, and Active Transportation \$ 4,698 N Abbotsford Community Energy and Emissions Inventory Modeling and Update Project Capacity Building - Long-Term Infrastructure Planning \$ 16,000 Y Abbotsford Fence Installation - Salton Road Pedestrian Overpass Local Roads, Bridges, and Active Transportation \$ 5,302 Y Local Roads, Bridges, and Active Transportation \$ 138,000 Y Abbotsford Bridge Betterments Project - Various Locations Local Roads, Bridges, and Active Transportation \$ 138,000 Y Abbotsford Bridge Betterments Project - Various Locations Local Roads, Bridges, and Active Transportation \$ 272,231 Y Abbotsford Centennial Outdoor Pool Update Recreational Infrastructure \$ 6,26,000 Y Abbotsford JAMES Plant Digester Room Air Handling Unit Wastewater \$ 77,209 N Abbotsford Townline Wellfield Renewal Dirinking Water \$ 145,342 N Infrastructure Renewal - Marshall Wells Dirinking Water \$ 145,342 N Infrastructure Renewal - Marshall Wells Dirinking Water \$ 145,342 N Infrastructure Renewal - Marshall Wells Dirinking Water \$ 1,2,032 N Abbotsford McKee Road at McKee Drive - Traffic Signal Installation Local Roads, Bridges, and Active Transportation \$ 6,363 N Abbotsford George Ferguson Way at Babich Street - Traffic Signal Upgrade Local Roads, Bridges, and Active Transportation \$ 7,994 N Abbotsford Storm Culvert Revitalization - Various Locations Waster Waster \$ 23,707 N Abbotsford Storm Culvert Revitalization - Various Locations Waster \$ 23,006 N N Lehman Road at Harris Road - Traffic Signal Installation Local Roads, Bridges, and Active Transportation \$ 41,659 N Abbotsford McLennan Road at Harris Road - Traffic Signal Installation Local Roads, Bridges, and Active Transportation \$ 98,317 N Abbotsford McLennan Road at Harris Road - Traffic Signal Installation Local Roads, Bridges, and Active Transportation \$ 10,2 | | | | | | |
| Abbotsford Bridge Replacement - Campbell Road & Interprovincial Highway Local Roads, Bridges, and Active Transportation \$ 4.698 N Abbotsford Fence Installation - Salton Road Pedestrian Overpass Local Roads, Bridges, and Active Transportation \$ 5.302 Y Abbotsford Fence Installation - Salton Road Pedestrian Overpass Local Roads, Bridges, and Active Transportation \$ 5.302 Y Abbotsford Surnas Mountain Road - Multi-Use Path Construction (Dawson Street to Farina Road) Farina Road) Abbotsford Bridge Betterments Project - Various Locations Local Roads, Bridges, and Active Transportation \$ 138,000 Y Abbotsford Bridge Betterments Project - Various Locations Local Roads, Bridges, and Active Transportation \$ 272,231 Y Abbotsford Centennial Outdoor Pool Update Recreational Infrastructure \$ 626,000 Y Abbotsford JAMES Plant Digester Room Air Handling Unit Wastewater \$ 77,209 N Abbotsford Townline Wellfield Renewal Drinking Water \$ 145,342 N Abbotsford Infrastructure Renewal - Marshall Wells Drinking Water \$ 145,342 N Abbotsford McKee Road at McKee Drive - Traffic Signal Installation Local Roads, Bridges, and Active Transportation \$ 6,363 N Abbotsford George Ferguson Way at Babich Street - Traffic Signal Lygrade Local Roads, Bridges, and Active Transportation \$ 6,363 N Abbotsford George Ferguson Way at Babich Street - Traffic Signal Lygrade Local Roads, Bridges, and Active Transportation \$ 7,994 N Abbotsford Storm Culvert Revitalization - Various Locations Wastewater \$ 17,367 N Abbotsford Storm Culvert Revitalization - Various Locations Wastewater \$ 222 Building Condition Assessments Capacity Building - Asset Management \$ 23,707 N Abbotsford Mit. Lehman Road at Harris Road - Traffic Signal Installation Local Roads, Bridges, and Active Transportation \$ 116,99 N Abbotsford Mit. Lehman Road at Harris Road - Traffic Signal Installation Local Roads, Bridges, and Active Transportation \$ 136,017 N Abbotsford Mit. Lehman Road at Harris Road - Traffic Signal Installation Local Roads, Bridges, and Active Transportation \$ 141,699 N Abbot | | | | | | |
| Abbotsford Community Energy and Emissions Inventory Modeling and Update Project Abbotsford Fence Installation - Salton Road Pedestrian Overpass Local Roads, Bridges, and Active Transportation Sumas Mountain Road - Multi-Use Path Construction (Dawson Street to Farina Road) Abbotsford Bridge Betterments Project - Various Locations Abbotsford Centennial Outdoor Pool Update Abbotsford JAMES Plant Digseter Room Air Handling Unit Abbotsford JAMES Plant Digseter Room Air Handling Unit Abbotsford Townline Wellfield Renewal Townline Wellfield Renewal Abbotsford Townline Wellfield Renewal Abbotsford McKee Road at McKee Drive - Traffic Signal Installation Abbotsford McKee Road at McKee Drive - Traffic Signal Upgrade Dirinking Water Searer Wellfields - Drinking Water Wells - Renewal Project Dirinking Water Storm Culvert Revitalization - Various Locations Wastewater Storm Culvert Revitalization - Various Locations Abbotsford Storm Culvert Revitalization - Various Locations Wastewater Storm Culvert Revitalization - Various Locations Abbotsford Sike Lanes Expansion and Retrofit Abbotsford Mit. Lehman Road at Harris Road - Traffic Signal Installation Local Roads, Bridges, and Active Transportation Storm Culvert Revitalization - Various Locations Wastewater Storm Culvert Revitalization - Various Locations Wastewater Storm Culvert Revitalization - Various Locations Wastewater Storm Culvert Revitalization - Various Locations Abbotsford Bike Lanes Expansion and Retrofit Local Roads, Bridges, and Active Transportation Storm Culvert Revitalization - Various Locations Wastewater Storm Culvert Revitalization - Various Loca | | | | , , | | |
| Abbotsford Fence Installation - Sation Road Pedestrian Overpass Local Roads, Bridges, and Active Transportation \$ 5,302 Y Abbotsford Sumas Mountain Road - Multi-Use Path Construction (Dawson Street to Farina Road) Abbotsford Bridge Betterments Project - Various Locations Local Roads, Bridges, and Active Transportation \$ 138,000 Y Abbotsford Centenial Quidor Pool Update Recreational Infrastructure \$ 626,000 Y Abbotsford Centenial Quidor Pool Update Recreational Infrastructure \$ 77,209 N Abbotsford JAMES Plant Digester Room Air Handling Unit Wastewater \$ 77,209 N Abbotsford Townline Welffield Renewal Drinking Water \$ 145,342 N Abbotsford Infrastructure Renewal - Marshall Wells Drinking Water \$ 2,032 N Abbotsford McKee Road at McKee Drive - Traffic Signal Installation Local Roads, Bridges, and Active Transportation \$ 6,363 N Abbotsford George Ferguson Way at Babich Street - Traffic Signal Upgrade Local Roads, Bridges, and Active Transportation \$ 7,994 N Abbotsford Eastern Wellfields - Drinking Water S 17,367 N Abbotsford Eastern Wellfields - Drinking Water S 17,367 N Abbotsford Storm Culvert Revitalization - Various Locations Wastewater \$ 17,367 N Abbotsford 2022 Building Condition Assessments Capacity Building - Asset Management \$ 28,066 N Abbotsford Mt. Lehman Road at Harris Road - Traffic Signal Installation Local Roads, Bridges, and Active Transportation \$ 41,669 N Abbotsford Montrose Avenue - BC Transit Exchange - Construction Public Transit S 102,911 N Abbotsford Walking Paths Construction and Rehabilitation Local Roads, Bridges, and Active Transportation \$ 138,770 N Alberni-Clayoquot Water System Upgrades - Community of Millstream Drinking Water \$ 108,770 N Alberni-Clayoquot Water System Upgrades - Community of Millstream Drinking Water \$ 49,698 N Alberni-Clayoquot Long Beach Airport - Safety Upgrade Recreational Infrastructure \$ 49,698 | | | | | , | |
| Abbotsford Sumas Mountain Road - Multi-Use Path Construction (Dawson Street to Farina Road) Abbotsford Bridge Betterments Project - Various Locations Local Roads, Bridges, and Active Transportation \$ 272,231 Y Abbotsford Centennial Outdoor Pool Update Recreational Infrastructure \$ 626,000 Y Abbotsford JAMES Plant Digester Room Air Handling Unit Wastewater \$ 77,209 N Abbotsford Townline Wellfield Renewal Drinking Water \$ 145,342 N Abbotsford Infrastructure Renewal - Marshall Wells Drinking Water \$ 145,342 N Abbotsford McKee Road at McKee Drive - Traffic Signal Installation Local Roads, Bridges, and Active Transportation \$ 6,363 N Abbotsford McKee Road at McKee Drive - Traffic Signal Upgrade Local Roads, Bridges, and Active Transportation \$ 7,994 N Abbotsford Eastern Wellfields - Drinking Water Wells - Renewal Project Drinking Water \$ 17,367 N Abbotsford Storm Culvert Revitalization - Various Locations Wastewater \$ 23,707 N Abbotsford Storm Culvert Revitalization - Various Locations Wastewater \$ 23,707 N Abbotsford 2022 Building Condition Assessments Capacity Building - Asset Management \$ 23,707 N Abbotsford Mt. Lehman Road at Harins Road - Traffic Signal Installation Local Roads, Bridges, and Active Transportation \$ 41,659 N Abbotsford Mt. Lehman Road at Harins Road - Traffic Signal Installation Local Roads, Bridges, and Active Transportation \$ 98,317 N Abbotsford Mt. Lehman Road at Harins Road - Traffic Signal Installation Local Roads, Bridges, and Active Transportation \$ 98,317 N Abbotsford Mt. Lehman Road at Harins Road - Traffic Signal Installation Local Roads, Bridges, and Active Transportation \$ 98,317 N Abbotsford Mt. Lehman Road at Harins Road - Traffic Signal Installation Local Roads, Bridges, and Active Transportation \$ 98,317 N Abbotsford Mt. Lehman Road at Harins Road - Traffic Signal Installation Local Roads, Bridges, and Active Transportation \$ 98,317 N Abbotsford Montrose Avenue - BC Transit Exchange - Construction - Public Transit Signal Road - Ro | | | | | · · · · · · · · · · · · · · · · · · · | <u> </u> |
| Abbotsford Bridge Betterments Project - Various Locations Local Roads, Bridges, and Active Transportation \$ 139,000 Y Abbotsford Centenial Outdoor Pool Update Recreational Infrastructure \$ 626,000 Y Abbotsford JAMES Plant Digester Room Air Handling Unit Wastewater \$ 77,209 N Abbotsford Townline Welffield Renewal Dirinking Water \$ 145,342 N Abbotsford Townline Welffield Renewal Dirinking Water \$ 145,342 N Abbotsford Infrastructure Renewal - Marshall Wells Dirinking Water \$ 2,032 N Abbotsford McKee Road at McKee Drive - Traffic Signal Installation Local Roads, Bridges, and Active Transportation \$ 7,994 N Abbotsford George Ferguson Way at Babich Street - Traffic Signal Upgrade Local Roads, Bridges, and Active Transportation \$ 7,994 N Abbotsford Eastern Wellfields - Dirinking Water Wells - Renewal Project Dirinking Water \$ 117,367 N Abbotsford Storm Culvert Revitalization - Various Locations Xost Mastewater \$ 23,707 N Abbotsford Storm Culvert Revitalization - Various Locations Xost McLehman Road at Harris Road - Traffic Signal Installation Local Roads, Bridges, and Active Transportation \$ 28,066 N Abbotsford Mt. Lehman Road at Harris Road - Traffic Signal Installation Local Roads, Bridges, and Active Transportation \$ 98,317 N Abbotsford Bike Lanes Expansion and Retrofit Local Roads, Bridges, and Active Transportation \$ 98,317 N Abbotsford Montrose Avenue - BC Transit Exchange - Construction Public Transit Abbotsford Walking Paths Construction and Rehabilitation Local Roads, Bridges, and Active Transportation \$ 98,317 N Abbotsford Walking Paths Construction and Rehabilitation Local Roads, Bridges, and Active Transportation \$ 98,317 N Abbotsford Walking Paths Construction and Rehabilitation Local Roads, Bridges, and Active Transportation \$ 100,770 N Abbotsford Walking Paths Construction and Rehabilitation Local Roads, Bridges, and Active Transportation \$ 100,770 N Abbotsford Walking Paths Construction and Rehabilitation Local Roads, Bridges, and Active Transportation \$ 100,770 N Abbotsford Walking Paths Construction | Abbotsford | · · · · · · · · · · · · · · · · · · · | Local Roads, Bridges, and Active Transportation | \$ | 5,302 | Υ |
| Abbotsford Centennial Outdoor Pool Update Recreational Infrastructure \$ 626,000 Y Abbotsford JAMES Plant Digester Room Air Handling Unit Wastewater \$ 77,209 N Abbotsford Townline Wellfield Renewal Drinking Water \$ 145,342 N Abbotsford Infrastructure Renewal - Marshall Wells Drinking Water \$ 2,032 N Abbotsford Infrastructure Renewal - Marshall Wells Drinking Water \$ 2,032 N Abbotsford McKee Road at McKee Drive - Traffic Signal Installation Local Roads, Bridges, and Active Transportation \$ 6,363 N Abbotsford George Ferguson Way at Babich Street - Traffic Signal Upgrade Local Roads, Bridges, and Active Transportation \$ 7,994 N Abbotsford Eastern Wellfields - Drinking Water Wells - Renewal Project Drinking Water Storm Culvert Revitalization - Various Locations Wastewater \$ 23,707 N Abbotsford Storm Culvert Revitalization - Various Locations Wastewater \$ 23,707 N Abbotsford 2022 Building Condition Assessments Capacity Building - Asset Management \$ 28,066 N Abbotsford Mt. Lehman Road at Harris Road - Traffic Signal Installation Local Roads, Bridges, and Active Transportation \$ 41,659 N Abbotsford Montrose Avenue - BC Transit Exchange - Construction Public Transit Abbotsford Montrose Avenue - BC Transit Exchange - Construction Public Transit Drinking Water - Advanced Metering Infrastructure - Replacement and Licensing (Water Metering) Abbotsford Walking Paths Construction and Rehabilitation Local Roads, Bridges, and Active Transportation \$ 108,770 N Alberni-Clayoquot Ososiolated Strategic Landfill Diversion Program Solid Waste \$ 1,367,047 N Alberni-Clayoquot Sproat Lake Community of Millstream Drinking Water \$ 3,3700 N Alberni-Clayoquot Beaver Creek Community Of Millstream Drinking Water \$ 49,698 N Alberni-Clayoquot Long Beach Airport - Safety Upgrade Recreational Infrastructure \$ 9,532 N Alberni-Clayoquot Consolidated Strategic Landfill Diversion - Community of Cherry Creek Recreational Infrastructure \$ 9,532 N Alberni-Clayoquot Community of Bamfield - Liquid Waste Management Plan Development Capacity Building - L | Abbotsford | · | Local Roads, Bridges, and Active Transportation | \$ | 138,000 | Υ |
| Abbotsford JAMES Plant Digester Room Air Handling Unit Wastewater \$ 77,209 N Abbotsford Townline Wellfield Renewal Drinking Water \$ 145,342 N Abbotsford Infrastructure Renewal Amarshall Wells Drinking Water \$ 2,032 N Abbotsford McKee Road at McKee Drive - Traffic Signal Installation Local Roads, Bridges, and Active Transportation \$ 6,363 N Abbotsford George Ferguson Way at Babich Street - Traffic Signal Upgrade Local Roads, Bridges, and Active Transportation \$ 7,994 N Abbotsford George Ferguson Way at Babich Street - Traffic Signal Upgrade Local Roads, Bridges, and Active Transportation \$ 7,994 N Abbotsford Eastern Wellfields - Drinking Water Wells - Renewal Project Drinking Water \$ 17,367 N Abbotsford Storm Culvert Revitalization - Various Locations Wastewater \$ 23,707 N Abbotsford Storm Culvert Revitalization - Various Locations Wastewater \$ 23,707 N Abbotsford 2022 Building Condition Assessments Capacity Building - Asset Management \$ 28,066 N Abbotsford Mt. Lehman Road at Harris Road - Traffic Signal Installation Local Roads, Bridges, and Active Transportation \$ 41,659 N Abbotsford Montrose Avenue - BC Transit Exchange - Construction Public Transit \$ 102,911 N Abbotsford Drinking Water - Advanced Metering Infrastructure - Replacement and Licensing (Water Metering) Drinking Water - Advanced Metering Infrastructure - Replacement and Licensing (Water Metering) Drinking Water - Advanced Metering Diversion Program Solid Waste Stream Upgrades - Community of Milistream Drinking Water \$ 1,367,047 N Alberni-Clayoquot Sproat Lake Community Hall - Various Upgrades Recreational Infrastructure \$ 38,790 N Alberni-Clayoquot Maple Hurst Park - Parking Lot Construction - Community of Cherry Creek Recreational Infrastructure \$ 9,532 N Alberni-Clayoquot Congar Smith Park - Sport Court Resurfacing and Upgrade Recreational Infrastructure \$ 61,919 Y Alberni-Clayoquot Community of Bamfield - Liquid Waste Management Plan Development Capacity Building - Local Airports \$ 46,507 Y Alberni-Clayoquot Community of Bamfield - Liquid Waste | Abbotsford | Bridge Betterments Project - Various Locations | Local Roads, Bridges, and Active Transportation | \$ | 272,231 | Υ |
| Abbotsford Townline Wellfield Renewal Drinking Water \$ 145,342 N Abbotsford Infrastructure Renewal - Marshall Wells Drinking Water \$ 2,032 N Abbotsford McKee Road at McKee Drive - Traffic Signal Installation Local Roads, Bridges, and Active Transportation \$ 6,363 N Abbotsford George Ferguson Way at Babich Street - Traffic Signal Upgrade Local Roads, Bridges, and Active Transportation \$ 7,994 N Abbotsford Eastern Wellfields - Drinking Water Wells - Renewal Project Drinking Water \$ 17,367 N Abbotsford Storm Culvert Revtalization - Various Locations Wastewater \$ 23,707 N Abbotsford Storm Culvert Revtalization - Various Locations Wastewater \$ 23,707 N Abbotsford 2022 Building Condition Assessments Capacity Building - Asset Management \$ 28,066 N Abbotsford Mt. Lehman Road at Harris Road - Traffic Signal Installation Local Roads, Bridges, and Active Transportation \$ 41,659 N Abbotsford Bike Lanes Expansion and Retrofit Local Roads, Bridges, and Active Transportation \$ 98,317 N Abbotsford Montrose Avenue - BC Transit Exchange - Construction Public Transit \$ 102,911 N Abbotsford Walking Paths Construction and Rehabilitation Local Roads, Bridges, and Active Transportation \$ 186,911 N Alberni-Clayoquot Walter System Upgrades Community of Millstream Drinking Water \$ 1,367,047 N Alberni-Clayoquot Sproat Lake Community Hall - Various Upgrades Regional and Local Airports \$ 49,698 N Alberni-Clayoquot Maple Hurst Park - Parking Lot Construction - Community of Central Regional Infrastructure \$ 9,532 N Alberni-Clayoquot Construction Search Jugrade Regional and Local Airports \$ 4,200 N Alberni-Clayoquot Construction Search Jugrade Regional Infrastructure \$ 9,532 N Alberni-Clayoquot Construction Search Jugrade Regional Infrastructure \$ 61,919 Y Alberni-Clayoquot Construction Construction - Community of Cherry Creek Recreational Infrastructure \$ 61,919 Y Alberni-Clayoquot Construction Geometric Plan Development Capacity Building - Long-Term Infrastructure Planning \$ 4,200 N | Abbotsford | Centennial Outdoor Pool Update | Recreational Infrastructure | \$ | 626,000 | Υ |
| Abbotsford McKee Road at McKee Drive - Traffic Signal Installation Local Roads, Bridges, and Active Transportation \$ 6,363 N Abbotsford George Ferguson Way at Babich Street - Traffic Signal Ugrade Local Roads, Bridges, and Active Transportation \$ 7,994 N Abbotsford Eastern Wellfields - Drinking Water Wells - Renewal Project Drinking Water Street - Traffic Signal Ugrade Local Roads, Bridges, and Active Transportation \$ 7,994 N Abbotsford Eastern Wellfields - Drinking Water Wells - Renewal Project Drinking Water Street - Traffic Signal Ugrade Drinking Water Street - Traffic Signal Ugrade Local Roads, Bridges, and Active Transportation \$ 17,367 N Abbotsford Storm Culvert Revitalization - Various Locations Wastewater \$ 23,707 N Abbotsford 2022 Building Condition Assessments Capacity Building - Asset Management \$ 28,066 N Abbotsford Mt. Lehman Road at Harris Road - Traffic Signal Installation Local Roads, Bridges, and Active Transportation \$ 41,659 N Abbotsford Bike Lanes Expansion and Retrofit Local Roads, Bridges, and Active Transportation \$ 98,317 N Abbotsford Montrose Avenue - BC Transit Exchange - Construction Public Transit Transit Water - Advanced Metering Infrastructure - Replacement and Licensing (Water Metering) Abbotsford Walking Paths Construction and Rehabilitation Local Roads, Bridges, and Active Transportation \$ 186,911 N Alberni-Clayoquot Consolidated Strategic Landfill Diversion Program Solid Waster System Uggrades - Community of Millistream Drinking Water - \$ 1,367,047 N Alberni-Clayoquot Sproat Lake Community Club - Hall Upgrade Recreational Infrastructure \$ 38,790 N Alberni-Clayoquot Maple Hurst Park - Parking Lot Construction - Community of Cherry Creek Recreational Infrastructure \$ 9,532 N Alberni-Clayoquot Cougar Smith Park - Sport Court Resurfacing and Uggrade Recreational Infrastructure \$ 9,532 N Alberni-Clayoquot Cougar Smith Park - Sport Court Resurfacing and Uggrade Recreational Infrastructure Signal Alberni-Clayoquot Cougar Smith Park - Sport Court Resurfacing and Uggrade Recreational I | Abbotsford | JAMES Plant Digester Room Air Handling Unit | Wastewater | \$ | 77,209 | N |
| Abbotsford McKee Road at McKee Drive - Traffic Signal Installation Local Roads, Bridges, and Active Transportation \$ 6,363 N Abbotsford George Ferguson Way at Babich Street - Traffic Signal Upgrade Local Roads, Bridges, and Active Transportation \$ 7,994 N Abbotsford Eastern Wellfields - Drinking Water Wells - Renewal Project Drinking Water Street - Traffic Signal Upgrade Drinking Water Wells - Renewal Project Drinking Water Street - Traffic Signal Upgrade Drinking Water Wells - Renewal Project Drinking Water Street - Traffic Signal Upgrade Street Drinking Water Street - Street Street - Street Street Street - Street Street - Street Street Street - Street Stree | Abbotsford | Townline Wellfield Renewal | Drinking Water | \$ | 145,342 | N |
| Abbotsford George Ferguson Way at Babich Street - Traffic Signal Upgrade Local Roads, Bridges, and Active Transportation \$ 7,994 N Abbotsford Eastern Wellfields - Drinking Water Wells - Renewal Project Drinking Water \$ 17,367 N Abbotsford Storm Culvert Revitalization - Various Locations Wastewater \$ 23,707 N Abbotsford 2022 Building Condition Assessments Capacity Building - Asset Management \$ 28,066 N Abbotsford Mt. Lehman Road at Harris Road - Traffic Signal Installation Local Roads, Bridges, and Active Transportation \$ 41,659 N Abbotsford Bike Lanes Expansion and Retrofit Local Roads, Bridges, and Active Transportation \$ 98,317 N Abbotsford Montrose Avenue - BC Transit Exchange - Construction Public Transit \$ 102,911 N Abbotsford Drinking Water - Advanced Metering Infrastructure - Replacement and Licensing (Water Metering) Abbotsford Walking Paths Construction and Rehabilitation Local Roads, Bridges, and Active Transportation \$ 108,770 N Alberni-Clayoquot Consolidated Strategic Landfill Diversion Program Solid Waste System Upgrades - Community of Millstream Drinking Water \$ 1,367,047 N Alberni-Clayoquot Water System Upgrades - Community of Millstream Drinking Water \$ 38,790 N Alberni-Clayoquot Beaver Creek Community Lugrade Recreational Infrastructure \$ 38,990 N Alberni-Clayoquot Long Beach Airport - Safety Upgrade Regional and Local Airports \$ 46,177 Y Alberni-Clayoquot Maple Hurst Park - Parking Lot Construction - Community of Cherry Creek Recreational Infrastructure \$ 9,532 N Alberni-Clayoquot Community of Bay Airtstrip (CYAL) - Apron and Runway Rehabilitation Regional and Local Airports \$ 4,200 N Altern Bay Alert Bay Airtstrip (CYAL) - Apron and Runway Rehabilitation Regional and Local Airports \$ 15,327 Y | Abbotsford | Infrastructure Renewal - Marshall Wells | | \$ | 2,032 | N |
| Abbotsford George Ferguson Way at Babich Street - Traffic Signal Upgrade Local Roads, Bridges, and Active Transportation \$ 7,994 N Abbotsford Eastern Wellfields - Drinking Water Wells - Renewal Project Drinking Water \$ 17,367 N Abbotsford Storm Culvert Revitalization - Various Locations Wastewater \$ 23,707 N Abbotsford 2022 Building Condition Assessments Capacity Building - Asset Management \$ 28,066 N Abbotsford Mt. Lehman Road at Harris Road - Traffic Signal Installation Local Roads, Bridges, and Active Transportation \$ 41,659 N Abbotsford Bike Lanes Expansion and Retrofit Local Roads, Bridges, and Active Transportation \$ 98,317 N Abbotsford Montrose Avenue - BC Transit Exchange - Construction Public Transit \$ 102,911 N Abbotsford Drinking Water - Advanced Metering Infrastructure - Replacement and Licensing (Water Metering) Abbotsford Walking Paths Construction and Rehabilitation Local Roads, Bridges, and Active Transportation \$ 108,770 N Alberni-Clayoquot Consolidated Strategic Landfill Diversion Program Solid Waste System Upgrades - Community of Millstream Drinking Water \$ 1,367,047 N Alberni-Clayoquot Water System Upgrades - Community of Millstream Drinking Water \$ 38,790 N Alberni-Clayoquot Beaver Creek Community Lugrade Recreational Infrastructure \$ 38,990 N Alberni-Clayoquot Long Beach Airport - Safety Upgrade Regional and Local Airports \$ 46,177 Y Alberni-Clayoquot Maple Hurst Park - Parking Lot Construction - Community of Cherry Creek Recreational Infrastructure \$ 9,532 N Alberni-Clayoquot Community of Bay Airtstrip (CYAL) - Apron and Runway Rehabilitation Regional and Local Airports \$ 4,200 N Altern Bay Alert Bay Airtstrip (CYAL) - Apron and Runway Rehabilitation Regional and Local Airports \$ 15,327 Y | Abbotsford | McKee Road at McKee Drive - Traffic Signal Installation | Local Roads, Bridges, and Active Transportation | \$ | 6,363 | N |
| Abbotsford Eastern Wellfields - Drinking Water Wells - Renewal Project Drinking Water Storm Culvert Revitalization - Various Locations Wastewater \$23,707 N Abbotsford 2022 Building Condition Assessments Capacity Building - Asset Management \$28,066 N Abbotsford Mt. Lehman Road at Harris Road - Traffic Signal Installation Local Roads, Bridges, and Active Transportation \$41,659 N Abbotsford Bike Lanes Expansion and Retrofit Local Roads, Bridges, and Active Transportation \$98,317 N Abbotsford Montrose Avenue - BC Transit Exchange - Construction Public Transit Prinking Water - Advanced Metering Infrastructure - Replacement and Licensing (Water Metering) Transit Exchange - Construction Local Roads, Bridges, and Active Transportation \$98,317 N Drinking Water - Advanced Metering Infrastructure - Replacement and Licensing (Water Metering) Transit Exchange - Construction and Rehabilitation Local Roads, Bridges, and Active Transportation \$108,770 N Drinking Water Description of Walking Paths Construction and Rehabilitation Local Roads, Bridges, and Active Transportation \$186,911 N Drinking Water Description of Walking Paths Construction and Rehabilitation Local Roads, Bridges, and Active Transportation \$186,911 N Drinking Water Description of Walking Paths Construction and Rehabilitation Local Roads, Bridges, and Active Transportation \$186,911 N Drinking Water Description of Walking Paths Construction and Rehabilitation Local Roads, Bridges, and Active Transportation \$186,911 N Drinking Water Description of Walking Paths Construction and Rehabilitation Drinking Water Description of Walking Paths Construction of Walking Paths Construction Drinking Water Description of Walking Paths Construction Drinking Water Description of Walking Paths Construction Drinking Water Description Drinkin | Abbotsford | <u> </u> | · | \$ | 7,994 | N |
| Abbotsford Storm Culvert Revitalization - Various Locations Wastewater \$23,707 N Abbotsford 2022 Building Condition Assessments Capacity Building - Asset Management \$28,666 N Abbotsford Mt. Lehman Road at Harris Road - Traffic Signal Installation Local Roads, Bridges, and Active Transportation \$41,659 N Abbotsford Bike Lanes Expansion and Retrofit Local Roads, Bridges, and Active Transportation \$98,317 N Abbotsford Montrose Avenue - BC Transit Exchange - Construction Public Transit \$102,911 N Abbotsford Drinking Water - Advanced Metering Infrastructure - Replacement and Licensing (Water Metering) Abbotsford Walking Paths Construction and Rehabilitation Local Roads, Bridges, and Active Transportation \$108,770 N Alberni-Clayoquot Consolidated Strategic Landfill Diversion Program Solid Waste \$1,367,047 N Alberni-Clayoquot Water System Upgrades - Community of Milistream Drinking Water \$40,500 Y Alberni-Clayoquot Beaver Creek Community Hall - Various Upgrades Recreational Infrastructure \$38,790 N Alberni-Clayoquot Long Beach Airport - Safety Upgrade Recreational Infrastructure \$40,698 N Alberni-Clayoquot Maple Hurst Park - Parking Lot Construction - Community of Cerry Creek Alberni-Clayoquot Cougar Smith Park - Sport Court Resurfacing and Upgrade Recreational Infrastructure \$9,532 N Alberni-Clayoquot Community of Bamfield - Liquid Waste Management Plan Development Alert Bay Alert Bay Airstrip (CYAL) - Apron and Runway Rehabilitation Regional and Local Airports \$15,327 Y | Abbotsford | | | \$ | | N |
| Abbotsford 2022 Building Condition Assessments Capacity Building - Asset Management \$28,066 N Abbotsford Mt. Lehman Road at Harris Road - Traffic Signal Installation Local Roads, Bridges, and Active Transportation \$41,659 N Abbotsford Bike Lanes Expansion and Retrofit Local Roads, Bridges, and Active Transportation \$93,317 N Abbotsford Montrose Avenue - BC Transit Exchange - Construction Public Transit \$102,911 N Abbotsford Drinking Water - Advanced Metering Infrastructure - Replacement and Licensing (Water Metering) Abbotsford Walking Paths Construction and Rehabilitation Local Roads, Bridges, and Active Transportation \$108,770 N Alberni-Clayoquot Consolidated Strategic Landfill Diversion Program Solid Waste \$1,367,047 N Alberni-Clayoquot Water System Upgrades - Community of Millstream Drinking Water \$40,500 Y Alberni-Clayoquot Sproat Lake Community Hall - Various Upgrades Recreational Infrastructure \$38,790 N Alberni-Clayoquot Beaver Creek Community Club - Hall Upgrade Recreational Infrastructure \$49,698 N Alberni-Clayoquot Long Beach Airport - Safety Upgrade Recreational Infrastructure \$9,532 N Alberni-Clayoquot Maple Hurst Park - Parking Lot Construction - Community of Cherry Creek Recreational Infrastructure \$9,532 N Alberni-Clayoquot Cougar Smith Park - Sport Court Resurfacing and Upgrade Recreational Infrastructure \$9,532 N Alberni-Clayoquot Community of Bamfield - Liquid Waste Management Plan Development Capacity Building - Long-Term Infrastructure Planning \$4,200 N Alert Bay Alert Bay Airtstrip (CYAL) - Apron and Runway Rehabilitation Regional and Local Airports \$15,327 Y | Abbotsford | | | \$ | | N |
| Abbotsford Mt. Lehman Road at Harris Road - Traffic Signal Installation Local Roads, Bridges, and Active Transportation \$ 41,659 N Abbotsford Bike Lanes Expansion and Retrofit Local Roads, Bridges, and Active Transportation \$ 98,317 N Abbotsford Montrose Avenue - BC Transit Exchange - Construction Public Transit \$ 102,911 N Abbotsford Drinking Water - Advanced Metering Infrastructure - Replacement and Licensing (Water Metering) Abbotsford Walking Paths Construction and Rehabilitation Local Roads, Bridges, and Active Transportation \$ 186,911 N Alberni-Clayoquot Consolidated Strategic Landfill Diversion Program Solid Waste \$ 1,367,047 N Alberni-Clayoquot Water System Upgrades - Community of Millstream Drinking Water \$ 40,500 Y Alberni-Clayoquot Sproat Lake Community Hall - Various Upgrades Recreational Infrastructure \$ 38,790 N Alberni-Clayoquot Beaver Creek Community Club - Hall Upgrade Recreational Infrastructure \$ 49,698 N Alberni-Clayoquot Maple Hurst Park - Parking Lot Construction - Community of Cherry Creek Recreational Infrastructure \$ 9,532 N Alberni-Clayoquot Cougar Smith Park - Sport Court Resurfacing and Upgrade Recreational Infrastructure \$ 61,919 Y Alberni-Clayoquot Community of Bamfield - Liquid Waste Management Plan Development Capacity Building - Long-Term Infrastructure Planning \$ 4,200 N Alert Bay Alert Bay Airtstrip (CYAL) - Apron and Runway Rehabilitation Regional and Local Airports | Abbotsford | 2022 Building Condition Assessments | Capacity Building - Asset Management | \$ | 28,066 | N |
| Abbotsford Bike Lanes Expansion and Retrofit Local Roads, Bridges, and Active Transportation \$98,317 N Abbotsford Montrose Avenue - BC Transit Exchange - Construction Public Transit \$102,911 N Abbotsford Drinking Water - Advanced Metering Infrastructure - Replacement and Licensing (Water Metering) Abbotsford Walking Paths Construction and Rehabilitation Local Roads, Bridges, and Active Transportation \$186,911 N Alberni-Clayoquot Consolidated Strategic Landfill Diversion Program Solid Waste \$1,367,047 N Alberni-Clayoquot Water System Upgrades - Community of Millstream Drinking Water \$40,500 Y Alberni-Clayoquot Sproat Lake Community Hall - Various Upgrades Recreational Infrastructure \$38,790 N Alberni-Clayoquot Beaver Creek Community Club - Hall Upgrade Recreational Infrastructure \$49,698 N Alberni-Clayoquot Maple Hurst Park - Parking Lot Construction - Community of Cherry Creek Alberni-Clayoquot Cougar Smith Park - Sport Court Resurfacing and Upgrade Recreational Infrastructure \$9,532 N Alberni-Clayoquot Community of Bamfield - Liquid Waste Management Plan Development Capacity Building - Long-Term Infrastructure Planning \$4,200 N Alert Bay Alert Bay Airtstrip (CYAL) - Apron and Runway Rehabilitation Regional and Local Airports \$15,327 Y | Abbotsford | <u> </u> | , , , | \$ | 41,659 | N |
| Abbotsford Montrose Avenue - BC Transit Exchange - Construction Public Transit \$102,911 N Abbotsford Drinking Water - Advanced Metering Infrastructure - Replacement and Licensing (Water Metering) Abbotsford Walking Paths Construction and Rehabilitation Local Roads, Bridges, and Active Transportation \$186,911 N Alberni-Clayoquot Consolidated Strategic Landfill Diversion Program Solid Waste \$1,367,047 N Alberni-Clayoquot Water System Upgrades - Community of Millstream Drinking Water \$40,500 Y Alberni-Clayoquot Sproat Lake Community Hall - Various Upgrades Recreational Infrastructure \$38,790 N Alberni-Clayoquot Beaver Creek Community Club - Hall Upgrade Recreational Infrastructure \$49,698 N Alberni-Clayoquot Long Beach Airport - Safety Upgrade Regional and Local Airports \$46,177 Y Alberni-Clayoquot Maple Hurst Park - Parking Lot Construction - Community of Cherry Creek Recreational Infrastructure \$9,532 N Alberni-Clayoquot Cougar Smith Park - Sport Court Resurfacing and Upgrade Recreational Infrastructure \$9,532 N Alberni-Clayoquot Community of Bamfield - Liquid Waste Management Plan Development Capacity Building - Long-Term Infrastructure Planning \$4,200 N Alert Bay Alert Bay Airtstrip (CYAL) - Apron and Runway Rehabilitation Regional and Local Airports \$15,327 Y | Abbotsford | | · | \$ | 98,317 | N |
| Abbotsford Drinking Water - Advanced Metering Infrastructure - Replacement and Licensing (Water Metering) Abbotsford Walking Paths Construction and Rehabilitation Local Roads, Bridges, and Active Transportation \$186,911 N Alberni-Clayoquot Consolidated Strategic Landfill Diversion Program Solid Waste \$1,367,047 N Alberni-Clayoquot Water System Upgrades - Community of Millstream Drinking Water \$40,500 Y Alberni-Clayoquot Sproat Lake Community Hall - Various Upgrades Recreational Infrastructure \$38,790 N Alberni-Clayoquot Beaver Creek Community Club - Hall Upgrade Regional and Local Airports \$46,177 Y Alberni-Clayoquot Maple Hurst Park - Parking Lot Construction - Community of Cherry Creek Recreational Infrastructure \$9,532 N Alberni-Clayoquot Cougar Smith Park - Sport Court Resurfacing and Upgrade Recreational Infrastructure \$61,919 Y Alberni-Clayoquot Community of Bamfield - Liquid Waste Management Plan Development Capacity Building - Long-Term Infrastructure Planning \$4,200 N Alert Bay Alert Bay Airtstrip (CYAL) - Apron and Runway Rehabilitation Regional and Local Airports \$15,327 Y | | ' | | \$ | · · | |
| Abbotsford Walking Paths Construction and Rehabilitation Local Roads, Bridges, and Active Transportation \$ 186,911 N Alberni-Clayoquot Consolidated Strategic Landfill Diversion Program Solid Waste \$ 1,367,047 N Alberni-Clayoquot Water System Upgrades - Community of Millstream Drinking Water \$ 40,500 Y Alberni-Clayoquot Sproat Lake Community Hall - Various Upgrades Recreational Infrastructure \$ 38,790 N Alberni-Clayoquot Beaver Creek Community Club - Hall Upgrade Recreational Infrastructure \$ 49,698 N Alberni-Clayoquot Long Beach Airport - Safety Upgrade Regional and Local Airports \$ 46,177 Y Alberni-Clayoquot Maple Hurst Park - Parking Lot Construction - Community of Cherry Creek Recreational Infrastructure \$ 9,532 N Alberni-Clayoquot Cougar Smith Park - Sport Court Resurfacing and Upgrade Recreational Infrastructure \$ 61,919 Y Alberni-Clayoquot Community of Bamfield - Liquid Waste Management Plan Development Capacity Building - Long-Term Infrastructure Planning \$ 4,200 N Alert Bay Alert Bay Airtstrip (CYAL) - Apron and Runway Rehabilitation Regional and Local Airports \$ 15,327 Y | Abbotsford | Drinking Water - Advanced Metering Infrastructure - Replacement and | | | · | N |
| Alberni-Clayoquot Consolidated Strategic Landfill Diversion Program Solid Waste \$1,367,047 N Alberni-Clayoquot Water System Upgrades - Community of Millstream Drinking Water \$40,500 Y Alberni-Clayoquot Sproat Lake Community Hall - Various Upgrades Recreational Infrastructure \$38,790 N Alberni-Clayoquot Beaver Creek Community Club - Hall Upgrade Recreational Infrastructure \$49,698 N Alberni-Clayoquot Long Beach Airport - Safety Upgrade Regional and Local Airports \$46,177 Y Alberni-Clayoquot Maple Hurst Park - Parking Lot Construction - Community of Cherry Creek Recreational Infrastructure \$9,532 N Alberni-Clayoquot Cougar Smith Park - Sport Court Resurfacing and Upgrade Recreational Infrastructure \$61,919 Y Alberni-Clayoquot Community of Bamfield - Liquid Waste Management Plan Development Capacity Building - Long-Term Infrastructure Planning \$4,200 N Alert Bay Alert Bay Airtstrip (CYAL) - Apron and Runway Rehabilitation Regional and Local Airports \$15,327 Y | Abbotsford | 0, | Local Roads, Bridges, and Active Transportation | \$ | 186,911 | N |
| Alberni-Clayoquot Water System Upgrades - Community of Millstream Drinking Water \$40,500 Y Alberni-Clayoquot Sproat Lake Community Hall - Various Upgrades Recreational Infrastructure \$38,790 N Alberni-Clayoquot Beaver Creek Community Club - Hall Upgrade Recreational Infrastructure \$49,698 N Alberni-Clayoquot Long Beach Airport - Safety Upgrade Regional and Local Airports \$46,177 Y Alberni-Clayoquot Maple Hurst Park - Parking Lot Construction - Community of Cherry Creek Recreational Infrastructure \$9,532 N Alberni-Clayoquot Cougar Smith Park - Sport Court Resurfacing and Upgrade Recreational Infrastructure \$61,919 Y Alberni-Clayoquot Community of Bamfield - Liquid Waste Management Plan Development Capacity Building - Long-Term Infrastructure Planning \$4,200 N Alert Bay Alert Bay Airtstrip (CYAL) - Apron and Runway Rehabilitation Regional and Local Airports \$15,327 Y | Alberni-Clayoquot | <u> </u> | Solid Waste | \$ | 1,367,047 | N |
| Alberni-Clayoquot Sproat Lake Community Hall - Various Upgrades Recreational Infrastructure \$38,790 N Alberni-Clayoquot Beaver Creek Community Club - Hall Upgrade Recreational Infrastructure \$49,698 N Alberni-Clayoquot Long Beach Airport - Safety Upgrade Regional and Local Airports \$46,177 Y Alberni-Clayoquot Maple Hurst Park - Parking Lot Construction - Community of Cherry Creek Recreational Infrastructure \$9,532 N Alberni-Clayoquot Cougar Smith Park - Sport Court Resurfacing and Upgrade Recreational Infrastructure \$61,919 Y Alberni-Clayoquot Community of Bamfield - Liquid Waste Management Plan Development Capacity Building - Long-Term Infrastructure Planning \$4,200 N Alert Bay Airtstrip (CYAL) - Apron and Runway Rehabilitation Regional and Local Airports \$15,327 Y | | <u> </u> | | \$ | | |
| Alberni-Clayoquot Beaver Creek Community Club - Hall Upgrade Recreational Infrastructure \$ 49,698 N Alberni-Clayoquot Long Beach Airport - Safety Upgrade Regional and Local Airports \$ 46,177 Y Alberni-Clayoquot Maple Hurst Park - Parking Lot Construction - Community of Cherry Creek Recreational Infrastructure \$ 9,532 N Alberni-Clayoquot Cougar Smith Park - Sport Court Resurfacing and Upgrade Recreational Infrastructure \$ 61,919 Y Alberni-Clayoquot Community of Bamfield - Liquid Waste Management Plan Development Capacity Building - Long-Term Infrastructure Planning \$ 4,200 N Alert Bay Airtstrip (CYAL) - Apron and Runway Rehabilitation Regional and Local Airports \$ 15,327 Y | | · · · · · · · · · · · · · · · · · · · | | \$ | , | N |
| Alberni-Clayoquot Long Beach Airport - Safety Upgrade Regional and Local Airports \$ 46,177 Y Alberni-Clayoquot Maple Hurst Park - Parking Lot Construction - Community of Cherry Creek Recreational Infrastructure \$ 9,532 N Alberni-Clayoquot Cougar Smith Park - Sport Court Resurfacing and Upgrade Recreational Infrastructure \$ 61,919 Y Alberni-Clayoquot Community of Bamfield - Liquid Waste Management Plan Development Capacity Building - Long-Term Infrastructure Planning \$ 4,200 N Alert Bay Airtstrip (CYAL) - Apron and Runway Rehabilitation Regional and Local Airports \$ 15,327 Y | | | Recreational Infrastructure | \$ | · | N |
| Alberni-Clayoquot Maple Hurst Park - Parking Lot Construction - Community of Cherry Creek Recreational Infrastructure \$ 9,532 N Alberni-Clayoquot Cougar Smith Park - Sport Court Resurfacing and Upgrade Recreational Infrastructure \$ 61,919 Y Alberni-Clayoquot Community of Bamfield - Liquid Waste Management Plan Development Capacity Building - Long-Term Infrastructure Planning \$ 4,200 N Alert Bay Airtstrip (CYAL) - Apron and Runway Rehabilitation Regional and Local Airports \$ 15,327 Y | | | | \$ | | |
| Alberni-Clayoquot Cougar Smith Park - Sport Court Resurfacing and Upgrade Recreational Infrastructure \$ 61,919 Y Alberni-Clayoquot Community of Bamfield - Liquid Waste Management Plan Development Capacity Building - Long-Term Infrastructure Planning \$ 4,200 N Alert Bay Airtstrip (CYAL) - Apron and Runway Rehabilitation Regional and Local Airports \$ 15,327 Y | • ' | | | т - | · · · · · · · · · · · · · · · · · · · | N |
| Alberni-Clayoquot Community of Bamfield - Liquid Waste Management Plan Development Capacity Building - Long-Term Infrastructure Planning \$ 4,200 N Alert Bay Airtstrip (CYAL) - Apron and Runway Rehabilitation Regional and Local Airports \$ 15,327 Y | · | | | | | |
| Alert Bay Airtstrip (CYAL) - Apron and Runway Rehabilitation Regional and Local Airports \$ 15,327 Y | | | | | | N |
| | | | | _ · | | |
| | Alert Bay | Alert Bay - Marine Lab Building - Washroom Installation | Cultural Infrastructure | \$ | 8,500 | Y |

| Ultimate Recipient | Project Title | Investment Category | Fu | nds Spent | Completed |
|--------------------|---|--|----|-----------|-----------|
| Armstrong | Danallanko Drive Upgrade | Local Roads, Bridges, and Active Transportation | \$ | 1,317,216 | Υ |
| Ashcroft | Ashcroft Water Treatment Plant Construction | Drinking Water | \$ | 138,047 | Υ |
| Belcarra | Official Community Plan (OCP) Update/Review | Capacity Building - Integrated Community Sustainability Planning | \$ | 59,526 | N |
| Belcarra | Asset Management Plan & Related Long-Term Financial Plan | Capacity Building - Asset Management | \$ | 19,303 | Υ |
| Belcarra | Midden Road - Paving Project | Local Roads, Bridges, and Active Transportation | \$ | 155,012 | Υ |
| Bowen Island | Bowen Island Trunk Road - Storm Sewer Replacement and Road Paving | Local Roads, Bridges, and Active Transportation | \$ | 235,442 | Υ |
| Bulkley-Nechako | Town of Smithers Public Transit Bus Lease Contribution | Public Transit | \$ | 10,000 | Υ |
| Bulkley-Nechako | District of Vanderhoof Airport - Rehabilitation | Regional and Local Airports | \$ | 66,135 | Υ |
| Bulkley-Nechako | Fraser Lake Arena and Innovation Center - Ammonia Plant and Building Envelope Upgrade | Recreational Infrastructure | \$ | 75,002 | Υ |
| Bulkley-Nechako | Burns Lake Mountain Bike Association Uptrack and Village Connector Construction | Recreational Infrastructure | \$ | 12,790 | Υ |
| Bulkley-Nechako | Stuart Lake Golf Club Equipment Storage and Maintenance Shop Construction | Recreational Infrastructure | \$ | 94,445 | N |
| Bulkley-Nechako | Multi-Use Pathway Construction - Smithers to Telkwa | Recreational Infrastructure | \$ | 29,034 | N |
| Bulkley-Nechako | Village of Telkwa - Riverside Pathway Construction | Recreational Infrastructure | \$ | 37,500 | Υ |
| Bulkley-Nechako | Village of Telkwa - BBQ Grounds Park - Infrastructure Installation | Recreational Infrastructure | \$ | 30,000 | Υ |
| Bulkley-Nechako | Multi-use Trail - Smithers to Telkwa - Phase 1 Detail Design | Recreational Infrastructure | \$ | 25,265 | N |
| Bulkley-Nechako | Bulkley Valley Pool and Recreation Centre - Roof Envelope Replacement | Recreational Infrastructure | \$ | 27,750 | Υ |
| Bulkley-Nechako | Omineca Cross-Country Ski Club - Track Lighting Upgrade | Recreational Infrastructure | \$ | 47,410 | N |
| Bulkley-Nechako | Beacon Theatre - Exterior Renovation | Cultural Infrastructure | \$ | 55,000 | Υ |
| Bulkley-Nechako | Pope Mountain Arts Building - Furnace Replacement | Community Energy Systems | \$ | 6,000 | N |
| Bulkley-Nechako | Fort St. James Snowmobile Club - Trail Bridge Replacement | Recreational Infrastructure | \$ | 11,506 | N |
| Bulkley-Nechako | Cluculz Lake Fire Department - New Hall Construction and Truck Purchase | Fire Halls and Fire Stations | \$ | 200,500 | N |
| Bulkley-Nechako | Southside Volunteer Fire Department Hall Rehabilitation | Fire Halls and Fire Stations | \$ | 17,780 | N |
| Bulkley-Nechako | Nechako Valley Exhibition - Cattle Barn Renovation | Recreational Infrastructure | \$ | 33,936 | N |
| Bulkley-Nechako | Knockholt Landfill - Expansion - Phase 3 | Solid Waste | \$ | 70,000 | N |
| Burnaby | Central Park Perimeter Urban Trail | Recreational Infrastructure | \$ | 474,699 | Υ |
| Burns Lake | Burns Lake Road Improvements - Various Streets | Local Roads, Bridges, and Active Transportation | \$ | 200,000 | Υ |
| Cache Creek | 2022 Sewer Plant - Upgrades | Wastewater | \$ | 30,201 | Υ |
| Cache Creek | 2022 Water Treatment Plant Upgrade | Drinking Water | \$ | 20,491 | Υ |
| Campbell River | Cycling Path Upgrades - Campbell River | Local Roads, Bridges, and Active Transportation | \$ | 26,228 | N |
| Campbell River | Marine Foreshore Restoration | Wastewater | \$ | 70,986 | Υ |
| Campbell River | Pedestrian Signal Crossings | Local Roads, Bridges, and Active Transportation | \$ | 32,599 | N |
| Campbell River | Asphalt Overlay Project | Local Roads, Bridges, and Active Transportation | \$ | 139,282 | N |
| Campbell River | Robron Community Sports Field - Artificial Turf Installation | Sport Infrastructure | \$ | 100,000 | N |

| Ultimate Recipient | Project Title | Investment Category | Fu | nds Spent | Completed |
|--------------------|--|--|----|-----------|-----------|
| Campbell River | New Transit Bus Shelters - Various Locations | Public Transit | \$ | 40,598 | N |
| Campbell River | Campbell River Sportsplex - Rehabilitation and Expansion | Recreational Infrastructure | \$ | 1,950,000 | Υ |
| Campbell River | Greenyway Loop Wayfinding & Signage | Local Roads, Bridges, and Active Transportation | \$ | 1,580 | Y |
| Campbell River | Willow Point Park Turf Installation | Sport Infrastructure | \$ | 11,118 | Υ |
| Campbell River | Maritime Heritage Centre - Envelope Upgrades | Cultural Infrastructure | \$ | 89,808 | Y |
| Campbell River | Municipal Broadband Network Project: 10th Ave Extension | Broadband Connectivity | \$ | 5,038 | Υ |
| Campbell River | Seagull Walkway - Surface Improvements | Recreational Infrastructure | \$ | 29,411 | N |
| Campbell River | Campbellton Neighborhood - Parkette Projects | Recreational Infrastructure | \$ | 54,349 | Υ |
| Campbell River | Robron Park - Pickleball Courts Construction | Recreational Infrastructure | \$ | 32,773 | N |
| Campbell River | Willow Park - Upgrades and Modifications for Baseball Field | Recreational Infrastructure | \$ | 84,145 | Υ |
| Campbell River | Baikie Island Bridge - Foundation Upgrade | Local Roads, Bridges, and Active Transportation | \$ | 131,820 | N |
| Campbell River | Maryland Park Improvements - Design and Construction | Recreational Infrastructure | \$ | 17,703 | N |
| Campbell River | Hilchey Road - Bike Lane Installation | Local Roads, Bridges, and Active Transportation | \$ | 114,215 | N |
| Capital | William Simmons Community Park - Trail Development | Recreational Infrastructure | \$ | 2,352 | N |
| Capital | Maliview Waste Water Treatment Plant Engineering Study and Design | Wastewater | \$ | 87,332 | N |
| Capital | Fulford Water Main Replacement | Drinking Water | \$ | 14,765 | N |
| Capital | Carpenter Road Community Park - Earthen Dam Assessment | Capacity Building - Asset Management | \$ | 10,040 | Υ |
| Capital | Rainbow Road Aquatic Centre - Pool Electrical Upgrades | Recreational Infrastructure | \$ | 42,502 | N |
| Capital | Salt Spring Island Library - Renovation | Cultural Infrastructure | \$ | 1,310 | Υ |
| Capital | Southern Gulf Islands Transportation Service Planning | Capacity Building - Long-Term Infrastructure Planning | \$ | 26,543 | Υ |
| Capital | Juan de Fuca Electoral Area - Long Term Strategic Recreation Plan | Capacity Building - Integrated Community Sustainability Planning | \$ | 40,000 | Υ |
| Capital | East Sooke Water Servicing Plan | Capacity Building - Long-Term Infrastructure Planning | \$ | 25,243 | N |
| Capital | Wilderness Mountain Water Service - Source Water Protection Plan | Capacity Building - Long-Term Infrastructure Planning | \$ | 19,479 | N |
| Capital | Revitalization of Centennial Park in Ganges Village | Recreational Infrastructure | \$ | 94,095 | N |
| Capital | Money Lake Dam - Detailed Design and Infrastructure Improvements | Drinking Water | \$ | 54,553 | N |
| Capital | Water System Upgrades at Sticks Allison Water Service | Drinking Water | \$ | 195 | N |
| Capital | Coppermine Community Park - Tennis Court Resurfacing Project | Recreational Infrastructure | \$ | 63,691 | Υ |
| Capital | Wieland Road Trail - New Construction | Recreational Infrastructure | \$ | 14,479 | N |
| Capital | Kemp Lake Fishing Dock - Purchase & Installation | Recreational Infrastructure | \$ | 2,343 | N |
| Capital | Wilderness Mountain Water Service - Water Treatment Assessment for Enhancement | Capacity Building - Long-Term Infrastructure Planning | \$ | 39,937 | N |
| Capital | Salt Spring Island Public Library HVAC Upgrade | Community Energy Systems | \$ | 135,942 | N |
| Capital | Beddis Water Treatment Plant Intake Improvement - Design and Construction | Drinking Water | \$ | 20,056 | N |
| Capital | Highland and Fernwood Water Treatment Plant Intake Improvement - Design and Construction | Drinking Water | \$ | 20,056 | N |
| Capital | Burgoyne Valley Community Farm - Construction of Community Composting Facility (Phase 2) | Solid Waste | \$ | 31,327 | N |

| Ultimate Recipient | Project Title | Investment Category | Fun | ds Spent | Completed |
|--------------------|---|--|-----|----------|-----------|
| Capital | Ganges Village Transportation Plan | Capacity Building - Long-Term Infrastructure Planning | \$ | 28,323 | N |
| Capital | Bus Shelter at West Horel Road and Fulford/Ganges Road Project | Public Transit | \$ | 830 | N |
| Capital | Gulf-INLET – Strategic Planning to Support Purposeful Travel in the SGI | Capacity Building - Integrated Community Sustainability Planning | \$ | 80,000 | Υ |
| Capital | Salt Spring Island Rainbow Recreation Centre Expansion – Multipurpose Room Addition | Recreational Infrastructure | \$ | 350,000 | Υ |
| Cariboo | Central Cariboo Recreation Complex Boiler Upgrade and Heat Recovery Conversion | Community Energy Systems | \$ | 38,779 | Υ |
| Cariboo | 100 Mile Snowmobile Club - Energy Efficiency Improvements - Warming Hut and Clubhouse | Community Energy Systems | \$ | 11,463 | Y |
| Cariboo | Solar Array at the South Cariboo Arena | Recreational Infrastructure | \$ | 88,354 | N |
| Cariboo | Horsefly Community Hall - Water System Upgrades | Drinking Water | \$ | 5,545 | Υ |
| Cariboo | Kersley Recreation Complex - Exterior Lighting - LED Upgrade | Community Energy Systems | \$ | 5,292 | Y |
| Cariboo | Miocene Community Hall - Lighting Upgrade | Community Energy Systems | \$ | 3,460 | Υ |
| Cariboo | Quesnel and District Antique Machinery Park - Upgrades to Infrastructure | Cultural Infrastructure | \$ | 19,000 | Y |
| Cariboo | Interlakes Community Hall - Lighting Upgrade | Community Energy Systems | \$ | 12,000 | Υ |
| Cariboo | Forest Grove Community Hall - Solar Panel Installation | Community Energy Systems | \$ | 64,116 | Υ |
| Cariboo | Kersley Recreation Complex and Arena - Water Treatment System Upgrade | Recreational Infrastructure | \$ | 6,000 | Υ |
| Cariboo | Solid Waste Transfer Stations - Tipper Bins Replacements | Solid Waste | \$ | 521,658 | N |
| Cariboo | Quesnel Landfill - Earthen Berm Construction | Solid Waste | \$ | 247,549 | Υ |
| Cariboo | Solid Waste Management Plan - 10-Year Update | Capacity Building - Long-Term Infrastructure Planning | \$ | 58,029 | N |
| Cariboo | Red Bluff Sewer System - Sanitation Truck Dump Station Installation | Wastewater | \$ | 60,000 | Υ |
| Cariboo | Community of Lac La Hache Drinking Water System - Design New Pumphouse and SCADA System | Drinking Water | \$ | 17,500 | Υ |
| Cariboo | Community of 108 Mile House - Curbside Garbage Totes for Garbage Collection | Solid Waste | \$ | 14,916 | Υ |
| Cariboo | Community of Lac La Hache - Water and Sewer Mains Re-alignment at McKinley Drive | Drinking Water | \$ | 120,000 | Υ |
| Cariboo | Big Lake Community Hall - Water Treatment System Installation | Drinking Water | \$ | 8,913 | Υ |
| Cariboo | Lone Butte Water Tower and Alice Singleton Heritage House - Solar Panel Installation | Community Energy Systems | \$ | 26,246 | Υ |
| Cariboo | Likely Community Hall - Solar Panel Installation | Community Energy Systems | \$ | 21,557 | Υ |
| Cariboo | Nimpo Lake Community Hall - On-Demand Hot Water System Installation | Community Energy Systems | \$ | 7,427 | Υ |
| Cariboo | Quesnel Arts and Recreation Center - Energy Saving Upgrades | Community Energy Systems | \$ | 29,484 | N |
| Cariboo | Quesnel Arena #2 - Retrofit of Boilers and Furnaces | Community Energy Systems | \$ | 25,000 | Υ |
| Cariboo | Quesnel Indoor Soccer Complex - Heat Recovery Ventilation System and Outdoor LED Lighting | Recreational Infrastructure | \$ | 9,909 | N |
| Cariboo | Cariboo Memorial Complex - Insulation Upgrade to Gibraltar Room Ceiling | Recreational Infrastructure | \$ | 50,000 | Υ |

| Ultimate Recipient | Project Title | Investment Category | Fund | s Spent | Completed |
|--------------------|--|--|------|---------|-----------|
| Castlegar | Millennium Park Washroom and Playground Upgrades | Recreational Infrastructure | \$ | 208,824 | N |
| Castlegar | Curbside Organics Implementation - Bin Purchase | Solid Waste | \$ | 26,869 | |
| Central Coast | Denny Island Community Water System | Drinking Water | \$ | 158,049 | N |
| Central Coast | Solid Waste Management Plan - 5-Year Effectiveness Review | Capacity Building - Long-Term Infrastructure Planning | \$ | 383 | |
| Central Coast | Bella Coola Valley - Official Community Plan Update | Capacity Building - Integrated Community Sustainability Planning | \$ | 6,345 | N |
| Central Coast | Solid Waste Management Plan 4 - Ground Water Monitoring | Capacity Building - Long-Term Infrastructure Planning | \$ | 50,404 | N |
| Central Kootenay | Cottonwood Lake Regional Park - Shelter Upgrades | Recreational Infrastructure | \$ | 4,971 | Υ |
| Central Kootenay | South Slocan Greenway Project | Recreational Infrastructure | \$ | 15,117 | N |
| Central Kootenay | Mt. Abriel Trail Network Recreation Infrastructure Phases 2 & 3 | Recreational Infrastructure | \$ | 20,000 | N |
| Central Kootenay | North Kootenay Lake Broadband Fibre Backhaul and Last Mile Infrastructure | Broadband Connectivity | \$ | 18,750 | Υ |
| Central Kootenay | Community Skating Facility at Morning Mountain Regional Park - Enhancement Project | Recreational Infrastructure | \$ | 7,064 | N |
| Central Kootenay | Storbo Road Water Users Society - Infrastructure Upgrades Project | Drinking Water | \$ | 6,250 | Υ |
| Central Kootenay | Boosting Internet Connectivity in the Creston Valley | Broadband Connectivity | \$ | 32,225 | Υ |
| Central Kootenay | Creston Education Centre (Window and Roofing Upgrade) | Community Energy Systems | \$ | 52,312 | N |
| Central Kootenay | Nelson Nordic Ski Club Recreation Infrastructure Upgrade Project | Recreational Infrastructure | \$ | 10,000 | Υ |
| Central Kootenay | Nelson Cycling Club Mountain Bike Trail Network Enhancement | Recreational Infrastructure | \$ | 25,000 | N |
| Central Kootenay | Upgrades to the existing Skattebo Reach Trail | Recreational Infrastructure | \$ | 7,001 | N |
| Central Kootenay | Ootischenia Improvement District - Watermain Capacity Upgrade | Drinking Water | \$ | 30,000 | Υ |
| Central Kootenay | Leecrest Improvement District Drinking Water System- Power Generator Upgrade Project | Drinking Water | \$ | 2,500 | Y |
| Central Kootenay | Nakusp and Area Community Trails Society - Dinner Creek Bridge Replacement on Peter Roulston Trail | Recreational Infrastructure | \$ | 2,500 | Υ |
| Central Kootenay | Taghum Community Society - Taghum Hall Recreation Infrastructure Project | Recreational Infrastructure | \$ | 12,500 | Υ |
| Central Kootenay | Nelson Tennis Club Multisport Complex - Final Phase | Recreational Infrastructure | \$ | 11,311 | N |
| Central Kootenay | Balfour Recreation Commission - Balfour Community Park and Playing Fields Upgrade | Recreational Infrastructure | \$ | 14,865 | N |
| Central Kootenay | Nelson Baseball Association - Queen Elizabeth Park Scoreboard & Spectator Bleachers Upgrade | Recreational Infrastructure | \$ | 6,500 | Υ |
| Central Kootenay | Sunshine Estates Water Utility Society - Power Generator Upgrade | Drinking Water | \$ | 3,800 | N |
| Central Kootenay | Salmo Ski Hill - Building Retrofit | Recreational Infrastructure | \$ | 60,000 | Y |
| Central Kootenay | Balfour Community Hall - Facility Access Upgrade | Recreational Infrastructure | \$ | 11,000 | N |
| Central Kootenay | Foster Creek Water Users' Community Water Mainline Replacement | Drinking Water | \$ | 39,000 | Υ |
| Central Kootenay | Columbia Basin Broadband Connectivity Project: Trail to Nelson Fibre Transport Expansion | Broadband Connectivity | \$ | 400,000 | N |
| Central Kootenay | Krestova Improvement District - Water Source Well Development | Drinking Water | \$ | 56,671 | N |

| Ultimate Recipient | Project Title | Investment Category | Fu | nds Spent | Completed |
|--------------------|--|--|----|-----------|-----------|
| Central Kootenay | The West Kootenay Gateway Visitors Centre - Construction | Tourism Infrastructure | \$ | 90,000 | N |
| Central Kootenay | Nakusp Marina Breakwater Replacement | Tourism Infrastructure | \$ | 15,000 | N |
| Central Kootenay | Crawford Creek Regional Park - Infrastructure Upgrade | Recreational Infrastructure | \$ | 5,000 | N |
| Central Kootenay | Lardeau Regional Park - Infrastructure Upgrade | Recreational Infrastructure | \$ | 20,000 | Υ |
| Central Kootenay | Woodbury Water System - Water Mainline Relocate | Drinking Water | \$ | 85,440 | Υ |
| Central Kootenay | Sunshine Bay Regional Park - Recreation Infrastructure Upgrade | Recreational Infrastructure | \$ | 65,000 | Υ |
| Central Kootenay | Cottonwood Lake Regional Park - Recreation Infrastructure Expansion | Recreational Infrastructure | \$ | 212,922 | Υ |
| Central Kootenay | Castlegar & District Community Complex Seniors Centre HVAC Upgrade | Community Energy Systems | \$ | 45,540 | Υ |
| Central Kootenay | Balfour Water System - Busk Road Mainline Upgrade | Drinking Water | \$ | 88,009 | Υ |
| Central Okanagan | Regional District of Central Okanagan Regional Strategic Transportation Plan | Capacity Building - Long-Term Infrastructure Planning | \$ | 99,648 | Υ |
| Central Okanagan | Joe Rich Community Park - Irrigation System Retrofit | Recreational Infrastructure | \$ | 2,925 | N |
| Central Okanagan | Killiney Bank Protection and Rehabilitation | Recreational Infrastructure | \$ | 12,835 | Υ |
| Central Okanagan | Westshore Estates Neighbourhood - Recreation Infrastructure Construction | Recreational Infrastructure | \$ | 7,950 | N |
| Central Okanagan | Fintry Park Upgrades | Recreational Infrastructure | \$ | 9,054 | N |
| Central Okanagan | Joe Rich Community Hall Upgrade | Recreational Infrastructure | \$ | 1,530 | Υ |
| Central Saanich | Maber Flats Agricultural Area - Stormwater Improvements | Wastewater | \$ | 85,033 | Υ |
| Central Saanich | Central Saanich Road Rehabilitation - Various Locations | Local Roads, Bridges, and Active Transportation | \$ | 251,132 | Υ |
| Chase | Drinking Water Pipe - Infrastructure Upgrades - Brooke Drive and Shepherd Road | Drinking Water | \$ | 41,040 | N |
| Chetwynd | Debt Servicing - Sewer Treatment Plant | Wastewater | \$ | 97,824 | N |
| Chetwynd | Debt Servicing - East Trunk Main | Wastewater | \$ | 74,689 | N |
| Chetwynd | Active Transportation Lighting Installation | Local Roads, Bridges, and Active Transportation | \$ | 74,766 | Υ |
| Chilliwack | Synthetic Turf Field Sports Facility Construction | Recreational Infrastructure | \$ | 1,552,000 | Υ |
| Chilliwack | Roads Rehabilitation / Repaving and Bike Lane Additions - Various Locations | Local Roads, Bridges, and Active Transportation | \$ | 1,820,118 | Υ |
| Chilliwack | Beginner Level Cycle Pump Track Construction | Recreational Infrastructure | \$ | 118,300 | Υ |
| Chilliwack | Chilliwack Fire Department - Firehall #2 Improvements | Fire Halls and Fire Stations | \$ | 19,987 | N |
| Chilliwack | City of Chilliwack - Community Plans Development | Capacity Building - Integrated Community Sustainability Planning | \$ | 91,551 | Y |
| Clearwater | Multi-Use Pathway Construction - Highway 5 to the Wells Gray Inn | Local Roads, Bridges, and Active Transportation | \$ | 128,485 | N |
| Clinton | Carson Street - Road Rehabilitation | Local Roads, Bridges, and Active Transportation | \$ | 278,455 | Υ |
| Coldstream | Storm Water Management Project - Coldstream Creek | Wastewater | \$ | 57,014 | Υ |
| Coldstream | Coldstream Station Parking Lot and Washroom Construction | Recreational Infrastructure | \$ | 815,166 | N |
| Coldstream | Lavington Wetland Drinking Water - Assessment and Improvement | Drinking Water | \$ | 16,366 | N |
| Coldstream | Lavington Park - Irrigation System Installation | Recreational Infrastructure | \$ | 5,400 | N |
| Columbia Shuswap | Saratoga Water Connection | Drinking Water | \$ | 261,674 | Υ |

| Ultimate Recipient | Project Title | Investment Category | Func | ds Spent | Completed |
|--------------------|--|--|------|-----------|-----------|
| Columbia Shuswap | Columbia-Shuswap Regional District - Comprehensive Asset Management Plan Development | Capacity Building - Asset Management | \$ | 5,385 | Υ |
| Columbia Shuswap | Bristow Road Boat Launch - Construction | Recreational Infrastructure | \$ | 106,359 | Υ |
| Columbia Shuswap | Golden Nordic Ski Club - Groomer Acquisition | Sport Infrastructure | \$ | 40,000 | Υ |
| Columbia Shuswap | Blind Bay - Streetlights Installation | Local Roads, Bridges, and Active Transportation | \$ | 28,605 | N |
| Columbia Shuswap | Golden Rodeo Grounds - Water Well Construction | Drinking Water | \$ | 5,644 | N |
| Columbia Shuswap | Falkland Drinking Water Service - Infrastructure Upgrades | Drinking Water | \$ | 26,219 | Υ |
| Columbia Shuswap | Cambie Community Hall - Water Infrastructure Replacement | Drinking Water | \$ | 45,552 | N |
| Columbia Shuswap | Windsor Road Boat Launch - Concrete Apron Replacement | Recreational Infrastructure | \$ | 43,975 | Υ |
| Columbia Shuswap | Golden Library Building - HVAC Energy Efficiency Upgrades | Community Energy Systems | \$ | 14,000 | N |
| Columbia Shuswap | Eagle Bay Community Park - New Construction | Recreational Infrastructure | \$ | 105,238 | N |
| Columbia Shuswap | Notch Hill Town Hall - Water Well Replacement | Drinking Water | \$ | 32,857 | N |
| Columbia Shuswap | Sorrento - Blind Bay Park - Multi-use Trail Construction | Recreational Infrastructure | \$ | 98,147 | N |
| Columbia Shuswap | Sunnybrae Community Park - Parking Lot Improvement | Recreational Infrastructure | \$ | 4,268 | N |
| Columbia Shuswap | Whitehead Road Boat Launch - Improvement Project | Recreational Infrastructure | \$ | 61,377 | N |
| Columbia Shuswap | Shuswap Fire Halls - Energy Efficiency Lighting Upgrades | Community Energy Systems | \$ | 11,246 | N |
| Columbia Shuswap | Ranchero - Deep Creek Firehall - Energy Efficiency Upgrades | Community Energy Systems | \$ | 36,005 | N |
| Columbia Shuswap | Falkland Seniors Hall - Flooring Replacement | Recreational Infrastructure | \$ | 6,944 | Υ |
| Columbia Shuswap | Sicamous Recreation Centre - Roof Replacement | Recreational Infrastructure | \$ | 65,243 | N |
| Columbia Shuswap | Yard Creek Park - Design and Construction | Recreational Infrastructure | \$ | 1,708 | N |
| Colwood | Low Carbon Resiliency Plan Development | Capacity Building - Integrated Community Sustainability Planning | \$ | 93,310 | Υ |
| Colwood | Allandale Road Works | Local Roads, Bridges, and Active Transportation | \$ | 1,453,884 | N |
| Colwood | Street Light Program - LED Upgrades | Local Roads, Bridges, and Active Transportation | \$ | 89,826 | Υ |
| Colwood | Colwood Sidewalk & Bike Lane Program | Local Roads, Bridges, and Active Transportation | \$ | 76,518 | N |
| Comox Valley RD | Denman Island - Cross Island Greenway and Trail Project | Local Roads, Bridges, and Active Transportation | \$ | 17,192 | N |
| Comox Valley RD | One Spot Trail - Improvements | Recreational Infrastructure | \$ | 219,220 | N |
| Comox Valley RD | Seal Bay Nature Park Management and Implementation - Phase 2 | Recreational Infrastructure | \$ | 110,383 | N |
| Comox Valley RD | Lazo Road Greenway Development | Local Roads, Bridges, and Active Transportation | \$ | 28,214 | N |
| Comox Valley RD | Black Creek - Oyster Bay Water Meter Replacement | Drinking Water | \$ | 17,500 | N |
| Comox Valley RD | Denman and Hornby Internet Landing Sites Installation | Broadband Connectivity | \$ | 140,671 | N |
| Comox Valley RD | Community of Union Bay - 3rd Street Watermain Replacement | Drinking Water | \$ | 15,835 | N |
| Comox Valley RD | Community of Mount Washington - Fire Hall Construction | Fire Halls and Fire Stations | \$ | 68,286 | N |
| Comox Valley RD | Extension of Sewer Services South - Phase 1 | Wastewater | \$ | 206,559 | N |
| Comox Valley RD | Electric Vehicle Charging Stations Installation | Community Energy Systems | \$ | 38,858 | N |
| Comox Valley RD | Dyke Road Park - Improvements | Recreational Infrastructure | \$ | 17,211 | N |
| Comox Town | Balmoral Avenue - Paving and Sidewalks Rehabilitation | Local Roads, Bridges, and Active Transportation | \$ | 37,703 | N |
| Comox Town | Beaufort Avenue - Road Widening, Bike Lanes, Sidewalks, and Underground Hydro Construction | Local Roads, Bridges, and Active Transportation | \$ | 58,836 | N |

| Ultimate Recipient | Project Title | Investment Category | Funds | Spent | Completed |
|--------------------|--|--|-------|-----------|-----------|
| Comox Town | Capilano Road - Resurface and Sidewalk Rehabilitation | Local Roads, Bridges, and Active Transportation | \$ | 73,684 | N |
| Comox Town | Rodello Street and Comox Avenue - Roundabout Construction | Local Roads, Bridges, and Active Transportation | \$ | 7,721 | N |
| Comox Town | Glacier View Drive and Comox Avenue - Roundabout Construction | Local Roads, Bridges, and Active Transportation | \$ | 20,713 | N |
| Comox Town | Koksilah Court - Road Resurfacing and Sidewalk Rehabilitation | Local Roads, Bridges, and Active Transportation | \$ | 63,832 | N |
| Comox Town | Noel Avenue Resurfacing - Aitken Street to Aspen Road | Local Roads, Bridges, and Active Transportation | \$ | 190,476 | N |
| Comox Town | Pritchard Road - Resurfacing and Sidewalk Rehabilitation | Local Roads, Bridges, and Active Transportation | \$ | 89,882 | Υ |
| Comox Town | Manor Drive - Storm Outfall Installation | Wastewater | \$ | 236,109 | N |
| Comox Town | Noel Avenue (West end) - Storm Outfall Installation | Wastewater | \$ | 10,202 | Υ |
| Coquitlam | Town Centre Park Wayfinding and Digital Parking Signs Installation | Recreational Infrastructure | \$ | 58,461 | Υ |
| Coquitlam | Pipeline Road Upgrade: Guildford Way to David Avenue | Local Roads, Bridges, and Active Transportation | \$ | 17,586 | N |
| Coquitlam | Public Wifi Installation | Broadband Connectivity | \$ | 100,000 | Υ |
| Coquitlam | Sport Court Improvements - Bramblewood Park Tennis Court | Sport Infrastructure | \$ | 122,303 | Υ |
| Coquitlam | Parks Infrastructure Replacement - Panorama Park, Alouette Park, Mundy Park, and Lawnbowling Green | Recreational Infrastructure | \$ | 350,000 | Υ |
| Coquitlam | In-Laid Pavement Marker Installation - Various Locations | Local Roads, Bridges, and Active Transportation | \$ | 101,497 | Υ |
| Coquitlam | 2022 Sidewalk Upgrade Program - Various Locations | Local Roads, Bridges, and Active Transportation | \$ | 15,000 | Υ |
| Coquitlam | Gatensbury Multi-Use Pathway (Port Moody border to Regan Avenue) | Local Roads, Bridges, and Active Transportation | \$ | 14,000 | N |
| Coquitlam | Guildford Greenway Project -Pinetree Way | Local Roads, Bridges, and Active Transportation | \$ | 13,744 | N |
| Coquitlam | Intersection Improvements - Falcon Drive and Runnel Drive | Local Roads, Bridges, and Active Transportation | \$ | 76,880 | Υ |
| Coquitlam | Intersection Improvements - Pinetree Road and Town Centre | Local Roads, Bridges, and Active Transportation | \$ | 60,000 | Υ |
| Coquitlam | Lougheed Highway - Multi-use Path Project (Christmas Way to Barnet Highway) | Local Roads, Bridges, and Active Transportation | \$ | 30,000 | N |
| Courtenay | Storm Drainage - 200 Back Road =- Storm Culvert Improvement | Wastewater | \$ | 40,000 | Υ |
| Courtenay | 6th St Bridge Multi-Use Active Transportation Bridge Construction | Local Roads, Bridges, and Active Transportation | \$ | 128,500 | N |
| Courtenay | 5th Street Bridge Refurbishment | Local Roads, Bridges, and Active Transportation | \$ | 640,000 | Υ |
| Courtenay | Bike Lanes and Paving - Old Island Hwy & 5th Street (Bridge to Headquarters) | Local Roads, Bridges, and Active Transportation | \$ | 406,633 | Υ |
| Courtenay | Fitzgerald Avenue - 4th Street to 5th Street - Asphalt Rehabilitation | Local Roads, Bridges, and Active Transportation | \$ | 153,319 | Υ |
| Courtenay | 10th Street - Willemar Avenue to Piercy Avenue - Asphalt Rehabilitation | Local Roads, Bridges, and Active Transportation | \$ | 194,937 | Υ |
| Courtenay | 14th Street - Cumberland Road to Willemar Avenue - Asphalt Rehabilitation | Local Roads, Bridges, and Active Transportation | \$ | 194,939 | Υ |
| Courtenay | Cowichan Avenue - Ryan Road to 4th Street East - Asphalt Rehabilitation | Local Roads, Bridges, and Active Transportation | \$ | 84,429 | Υ |
| Courtenay | Dingwall Road - Highway 19A to Western Road - Asphalt Rehabilitation | Local Roads, Bridges, and Active Transportation | \$ | 384,808 | Υ |
| Cowichan Valley RD | Mill Bay Wastewater Integration Phase 1 (Area A) | Wastewater | \$ 1 | 1,920,666 | N |
| Cowichan Valley RD | Ditidaht First Nation Microgrid Assessment | Capacity Building - Integrated Community Sustainability Planning | \$ | 134,009 | Υ |
| Cowichan Valley RD | Shawnigan Lake Village - Rail Trail Construction | Recreational Infrastructure | \$ | 27,964 | N |
| Cowichan Valley RD | Woodley Range Water System Upgrades | Drinking Water | \$ | 9,239 | N |
| Cowichan Valley RD | Shawnigan Beach Estates - Infiltration and Inflow Remediation | Wastewater | \$ | 16,005 | N |

| Ultimate Recipient | Project Title | Investment Category | Funds | s Spent | Completed |
|--------------------|--|--|-------|---------|-----------|
| Cowichan Valley RD | Kerry Village Drinking Water System - Treatment and New Source Evaluation | Capacity Building - Long-Term Infrastructure Planning | \$ | 1,488 | N |
| Cowichan Valley RD | Bright Angel Park Suspension Bridge Rehabilitation | Local Roads, Bridges, and Active Transportation | \$ | 42,858 | Υ |
| Cowichan Valley RD | Shawnigan Lake North - McKean Road Water Pipe Replacement | Drinking Water | \$ | 7,987 | Υ |
| Cowichan Valley RD | Woodley Range Water System - Electrical System Renewal | Drinking Water | \$ | 5,745 | Υ |
| Cowichan Valley RD | Douglas Hill Drinking Water System - Well Supply Line Pipe Replacement | Drinking Water | \$ | 24 | Υ |
| Cowichan Valley RD | Roadside Path Along Shawnigan Mill Bay Road | Local Roads, Bridges, and Active Transportation | \$ | 660,554 | N |
| Cowichan Valley RD | Shawnigan Lake Community Centre - Condition Based Assessment Upgrades | Recreational Infrastructure | \$ | 16,620 | N |
| Cowichan Valley RD | Shellwood Drinking Water System - Well Rehabilitation | Drinking Water | \$ | 2,271 | N |
| Cowichan Valley RD | Asset Management: Phase 2 - Cowichan Valley | Capacity Building - Asset Management | \$ | 233,099 | N |
| Cowichan Valley RD | Electoral Area E - Roadside Pathways Construction | Local Roads, Bridges, and Active Transportation | \$ | 21,013 | N |
| Cowichan Valley RD | Cobble Hill Village Sewer Treatment & Collection Upgrades | Wastewater | \$ | 36,123 | N |
| Cowichan Valley RD | Carlton Water System - Treatment Building Replacement | Drinking Water | \$ | 91,388 | Υ |
| Cowichan Valley RD | Cherry Point Drinking Water System - Electrical Upgrade | Drinking Water | \$ | 1,654 | N |
| Cowichan Valley RD | Dogwood Ridge Drinking Water System - Electrical System Renewal | Drinking Water | \$ | 1,031 | N |
| Cowichan Valley RD | Saltair Drinking Water System - Electrical System Renewal | Drinking Water | \$ | 1,031 | N |
| Cowichan Valley RD | Shawnigan Village - South Sector Liquid Waste Master Plan - Update | Capacity Building - Long-Term Infrastructure Planning | \$ | 14,605 | N |
| Cowichan Valley RD | Mesachie Sewer System Treatment Upgrade | Wastewater | \$ | 9,744 | N |
| Cowichan Valley RD | Eagle Heights Sewer - Electrical System Renewal | Wastewater | \$ | 5,251 | N |
| Cowichan Valley RD | Maple Hills Sewer System - Electrical System Renewal | Wastewater | \$ | 1,031 | N |
| Cowichan Valley RD | Mesachie Lake Playground Replacement | Recreational Infrastructure | \$ | 52,648 | Υ |
| Cowichan Valley RD | Wessex Ravine Park - Community Pathway Connection | Recreational Infrastructure | \$ | 27,572 | N |
| Cowichan Valley RD | Stocking Creek Park Pedestrian Bridge Replacement | Recreational Infrastructure | \$ | 100,000 | Υ |
| Cowichan Valley RD | Area G Community Trail Improvements | Recreational Infrastructure | \$ | 30,885 | Υ |
| Cowichan Valley RD | Thetis Island Community Wharf - Refurbishment - Phase 1 | Tourism Infrastructure | \$ | 24,200 | N |
| Cowichan Valley RD | Stoker Park - Beach Accessibility Improvements - Area I | Recreational Infrastructure | \$ | 3,309 | N |
| Cowichan Valley RD | Woodland Shores Trail Upgrades - Area I | Recreational Infrastructure | \$ | 97,777 | N |
| Cowichan Valley RD | Price Park Trail - Upgrades - Phase 2 | Recreational Infrastructure | \$ | 10,810 | N |
| Cowichan Valley RD | Cowichan Valley Regional District - Asset Management - Staff Capability Improvement Plan | Capacity Building - Asset Management | \$ | 2,358 | N |
| Cranbrook | 2018 Local Drainage Upgrades - Cranbrook | Wastewater | \$ | 82,940 | Υ |
| Cranbrook | Cranbrook Official Community Plan | Capacity Building - Integrated Community Sustainability Planning | \$ | 120,703 | N |
| Cranbrook | 2022 Capital Works Program - 4th Street North - Reconstruction | Local Roads, Bridges, and Active Transportation | \$ | 900,000 | Υ |
| Creston | Storm Water Retention Pond Construction- Schkurski Park | Wastewater | \$ | 13,119 | Y |
| Creston | Fire Hall Construction - New Construction - 1503 Cook Street | Fire Halls and Fire Stations | \$ | 100,000 | Υ |
| Creston | Hurl Street - Road Paving Project | Local Roads, Bridges, and Active Transportation | \$ | 215,629 | Y |
| Creston | Transportation Master Plan Development | Capacity Building - Long-Term Infrastructure Planning | \$ | 50,000 | Υ |

| Illtimata Basiniant | Project Title | , 3 | Euro | do Chant | Completed |
|---------------------|--|--|------|--------------------|-----------|
| Ultimate Recipient | Project Title Road Restoration - Various Locations - 2022 | Investment Category | | ds Spent 40,749 | Completed |
| Creston | | Local Roads, Bridges, and Active Transportation | \$ | , | NI NI |
| Daajing Giids | Transportation Network Improvement Project | Local Roads, Bridges, and Active Transportation | \$ | 56,414 | N |
| Dawson Creek | Camarlo Subdivision Paving (89th Avenue and 20A Street) | Local Roads, Bridges, and Active Transportation | \$ | 1,127,656 | l l |
| Dawson Creek | Road Reconstruction and Paving - 94th Avenue: 13th Street - 17th Street | Local Roads, Bridges, and Active Transportation | \$ | 931,117 | Y |
| Delta | Roadway Construction - Vantage Way - 76 Street to 80 Street | Local Roads, Bridges, and Active Transportation | \$ | 360,000 | <u>Y</u> |
| Delta | Multi-use path Construction - 44 Avenue - 48B Street to Arthur Drive | Local Roads, Bridges, and Active Transportation | \$ | 372,000 | N |
| Duncan | Storm Sewer Assesment - Duncan | Capacity Building - Asset Management | \$ | 18,095 | N |
| Duncan | Charles Hoey Railway Crossing - Pedestrian Crosswalk Installation | Local Roads, Bridges, and Active Transportation | \$ | 1,254 | N |
| Duncan | Transportation and Mobility Strategy | Capacity Building - Long-Term Infrastructure Planning | \$ | 58,069 | N |
| Duncan | Centennial Park - Water Park Facility Renewal | Recreational Infrastructure | \$ | 12,199 | Υ |
| Duncan | Duncan Drinking Water Supply - Groundwater Level Study | Capacity Building - Long-Term Infrastructure Planning | \$ | 16,595 | Υ |
| Duncan | Canada Avenue Rehabilitation and Cycling Lanes Addition | Local Roads, Bridges, and Active Transportation | \$ | 5,331 | N |
| Duncan | Third Street Renewal - Curb & Gutter | Wastewater | \$ | 41,711 | N |
| Duncan | Third Street - Sidewalk Renewal | Local Roads, Bridges, and Active Transportation | \$ | 4,666 | N |
| Duncan | Beech Road Sidewalk Upgrade | Local Roads, Bridges, and Active Transportation | \$ | 1,389 | N |
| Duncan | City of Duncan - Crosswalk Flashers Installation - Various Locations | Local Roads, Bridges, and Active Transportation | \$ | 21,000 | N |
| Duncan | Asset Management Plan - Development and Implementation | Capacity Building - Asset Management | \$ | 13,550 | N |
| Duncan | Official Community Plan - Update and Review | Capacity Building - Integrated Community Sustainability Planning | \$ | 35,722 | N |
| East Kootenay | Lazy Lake Water Level Control Diversion Ditch & Culvert | Recreational Infrastructure | \$ | 9,322 | Υ |
| East Kootenay | Key City Theatre Kitchen and Stage Renovation | Cultural Infrastructure | \$ | 49,000 | Υ |
| East Kootenay | Kootenay East Youth Soccer Association - Final Construction Costs | Recreational Infrastructure | \$ | 40,000 | Υ |
| East Kootenay | Electoral Areas B,C, and E - Broadband Connectivity Project | Broadband Connectivity | \$ | 210,000 | N |
| East Kootenay | Kimberley Broadband Connectivity at Wasa Junction | Broadband Connectivity | \$ | 200,000 | Υ |
| Enderby | Mill Avenue - Road Reconstruction | Local Roads, Bridges, and Active Transportation | \$ | 390,000 | Υ |
| Esquimalt | Wastewater Inflow and Infiltration Control Program - Township of Esquimalt | Wastewater | \$ | 84,608 | N |
| Esquimalt | Roads Corridor - Asset Management Program | Capacity Building - Asset Management | \$ | 100,383 | N |
| Esquimalt | Sanitary Lateral Replacement - 393 Fraser Street | Wastewater | \$ | 7,802 | N |
| Esquimalt | Sanitary Pipe Connection - Saxe Point Washroom | Wastewater | \$ | 30,109 | N |
| Esquimalt | Lyall Street Sidewalk & Speed Control | Local Roads, Bridges, and Active Transportation | \$ | 5,419 | N |
| Esquimalt | Kinver Street - Sidewalk Construction | Local Roads, Bridges, and Active Transportation | \$ | 43,376 | Υ |
| Esquimalt | Archie Browning Parking Lot Sidewalk Upgrade | Local Roads, Bridges, and Active Transportation | \$ | 1,595 | N |
| Esquimalt | Accessibility Ramps Installation | Local Roads, Bridges, and Active Transportation | \$ | 15,913 | Y |
| Esquimalt | Hither Green Park - Playground and Pathway Construction | Recreational Infrastructure | \$ | 168,245 | N |
| Esquimalt | Waterfront Parks - Gorge Pavilion Banquet and Reception Hall Construction | Cultural Infrastructure | \$ | 400,036 | Y |
| Fort St. James | Roads Rehabilitation 2022 - Various Locations | Local Roads, Bridges, and Active Transportation | \$ | 301,192 | Υ |
| Fort St. John | Pedestrian Controlled Crosswalk at 93 Street and 94 Avenue | Local Roads, Bridges, and Active Transportation | \$ | 136,580 | Υ |

| Ultimate Recipient | Project Title | Investment Category | Funç | ds Spent | Completed |
|--------------------|---|---|------|----------|-----------|
| Fort St. John | Sidewalks and Streetlighting - 84 Street between 93 Avenue and 100 Avenue | Local Roads, Bridges, and Active Transportation | \$ | 592,979 | N |
| Fort St. John | Solar System Trail Lighting | Local Roads, Bridges, and Active Transportation | \$ | 350,000 | Υ |
| Fraser Lake | Sidewalk and Curb Replacement - Endako Aveune | Local Roads, Bridges, and Active Transportation | \$ | 101,364 | Υ |
| Fraser Valley | Miracle Valley Aquifer Study | Capacity Building - Long-Term Infrastructure Planning | \$ | 7,526 | N |
| Fraser Valley | Hemlock Valley Transfer Station | Solid Waste | \$ | 46,174 | N |
| Fraser Valley | Wilson Dike - Park Access Stairs | Recreational Infrastructure | \$ | 3,040 | Υ |
| Fraser Valley | Thompson Regional Park - Playground Upgrade | Recreational Infrastructure | \$ | 57,138 | Υ |
| Fraser Valley | Hemlock Valley Community Trail Construction | Recreational Infrastructure | \$ | 2,500 | N |
| Fraser Valley | Yale Reservoir Structure and Longevity Assessment | Capacity Building - Long-Term Infrastructure Planning | \$ | 12,340 | N |
| Fraser Valley | Popkum Bus Shelter (South Side Yale Road) Installation | Public Transit | \$ | 7,564 | N |
| Fraser Valley | Community of Popkum - Fire Hall Modernization | Fire Halls and Fire Stations | \$ | 7,500 | N |
| Fraser Valley | Hemlock Fire Hall - Modernization & Renovations | Fire Halls and Fire Stations | \$ | 25,000 | N |
| Fraser Valley | Parkrose Wynd Neighbourhood - Connection Pressure Reduction | Drinking Water | \$ | 25,000 | Υ |
| Fraser Valley | West Popkum Sanitary Local Service Area Plan Update | Capacity Building - Long-Term Infrastructure Planning | \$ | 11,885 | N |
| Fraser Valley | Boston Bar Firehall - Modernization & Fire Truck Purchase | Fire Halls and Fire Stations | \$ | 191,705 | N |
| Fraser Valley | Morris Valley Roadside Trail - Bridge Safety Improvement | Recreational Infrastructure | \$ | 10,000 | N |
| Fraser Valley | Sustainable Sewer Service Delivery Policy and Sewer Gap Analysis Update | Capacity Building - Long-Term Infrastructure Planning | \$ | 19,650 | N |
| Fraser-Fort George | Tabor Lake Community Sewer System - Embankment Rehabilitation | Wastewater | \$ | 2,388 | Υ |
| Fraser-Fort George | Cummings Road Regional Transfer Station Conversion | Solid Waste | \$ | 441,157 | Υ |
| Fraser-Fort George | Prince George Leisure Pool - Replacement Project | Recreational Infrastructure | \$ | 750,000 | Υ |
| Fraser-Fort George | Solid Waste Transfer Sites - Collection Container Replacement | Solid Waste | \$ | 849,775 | N |
| Fraser-Fort George | Fraser-Fort George Regional Parks - Visitor Infrastructure Replacement and Upgrades | Recreational Infrastructure | \$ | 232,892 | N |
| Fruitvale | Pine Avenue - Road Reconstruction | Local Roads, Bridges, and Active Transportation | \$ | 41,936 | Υ |
| Gibsons | 2022 Road Rehabilitation - Reed Road and Payne Road | Local Roads, Bridges, and Active Transportation | \$ | 149,245 | Υ |
| Gibsons | Dougall Park - Tennis Court Enhancement | Recreational Infrastructure | \$ | 39,812 | Υ |
| Gibsons | School Road - Roadway and Wharf Rehabilitation Project | Local Roads, Bridges, and Active Transportation | \$ | 32,307 | N |
| Gibsons | Natural Asset Inventory and Assessment - Source to Sea | Capacity Building - Asset Management | \$ | 13,515 | N |
| Gold River | SCADA Upgrade Project - Wastewater and Drinking Water Systems | Drinking Water | \$ | 178,395 | N |
| Gold River | Dring Water Well #3 - Rehabiliation - Motor and Pump Replacement | Drinking Water | \$ | 68,465 | Υ |
| Golden | Dike Improvements | Disaster Mitigation | \$ | 881,363 | Υ |
| Golden | Transportation Master Plan | Capacity Building - Long-Term Infrastructure Planning | \$ | 43,192 | N |
| Golden | 2022 Road Rehabilitation - Capital Paving Expenditures | Local Roads, Bridges, and Active Transportation | \$ | 275,000 | Υ |
| Golden | Mount 7 Recreation Complex - Ice Rink and Basketball Court Upgrades 2022 | Recreational Infrastructure | \$ | 29,021 | Υ |
| Grand Forks | Boundary Drive & 78th Ave - Road Rehabilitation | Local Roads, Bridges, and Active Transportation | \$ | 24,247 | Υ |
| Grand Forks | Donaldson Drive Road Rehabilitation | Local Roads, Bridges, and Active Transportation | \$ | 175,602 | Υ |

| Ultimate Recipient | Project Title | Investment Category | Fu | nds Spent | Completed |
|--------------------|---|---|----|-----------|-----------|
| Grand Forks | 10th Street Road Rehabilitation | Local Roads, Bridges, and Active Transportation | \$ | 17,675 | Y |
| Grand Forks | Kettle River Sewer Main River Crossing | Wastewater | \$ | 364,771 | Y |
| Granisle | Asset Management Plan Update | Capacity Building - Asset Management | \$ | 20,191 | Υ |
| Granisle | Small Biomass Heating System - Back-up Boiler Installation | Community Energy Systems | \$ | 10,347 | Υ |
| Granisle | Main Biomass Heating System - Back-up Boiler Installation | Community Energy Systems | \$ | 15,138 | Υ |
| GVRD | Acadia Park - Pedestrian Improvements - University of British Columbia | Local Roads, Bridges, and Active Transportation | \$ | 100,000 | Υ |
| Hazelton | Upper Skeena Recreation Centre | Recreational Infrastructure | \$ | 177,922 | Υ |
| Highlands | Culvert Replacements 2022 | Wastewater | \$ | 147,002 | Υ |
| Houston | District of Houston - 2022 Road Upgrades - Various Locations | Local Roads, Bridges, and Active Transportation | \$ | 455,334 | N |
| Houston | Telkwa Subdivision - Rail Crossing Rehabilitation | Local Roads, Bridges, and Active Transportation | \$ | 152,452 | Υ |
| Hudson's Hope | Hudson's Hope Water Infrastructure Projects - Valve and Hydrant Replacement | Drinking Water | \$ | 205,103 | Υ |
| Kamloops | Active Transportation Infrastructure - Howe Road, Oak Road, Wood Street, Fraser Street, Qu'Appelle Road | Local Roads, Bridges, and Active Transportation | \$ | 553,707 | N |
| Kamloops | Tranquille and Airport Gateway Enhancement – Crestline Street to Airport Road | Local Roads, Bridges, and Active Transportation | \$ | 272,432 | N |
| Kamloops | Riverside Park - Water Park Construction | Recreational Infrastructure | \$ | 2,223,569 | N |
| Kamloops | McAurthur Island Boat Launch and Valleyview Boat Launch - Improvement Projects | Recreational Infrastructure | \$ | 57,834 | N |
| Kamloops | Pedestrian Crossing Improvements - Various Locations | Local Roads, Bridges, and Active Transportation | \$ | 346,495 | N |
| Kamloops | Lorne Street - Road, Water and Sewer Improvements | Wastewater | \$ | 136,356 | N |
| Kamloops | 12th Street - Kenora Road to Tranquille Road Reconstruction | Local Roads, Bridges, and Active Transportation | \$ | 190,998 | N |
| Kamloops | Overlander Park - Washroom Installation | Recreational Infrastructure | \$ | 98,706 | N |
| Kaslo | A Avenue - Watermain Replacement | Drinking Water | \$ | 450,045 | N |
| Kaslo | 2022 Streetlight Conversion to LED | Community Energy Systems | \$ | 12,949 | Υ |
| Kelowna | Bicycle Network Construction - Kelowna | Local Roads, Bridges, and Active Transportation | \$ | 40,327 | N |
| Kelowna | Roads Resurfacing | Local Roads, Bridges, and Active Transportation | \$ | 777,700 | Y |
| Kelowna | Knox Mountain Park Improvements | Recreational Infrastructure | \$ | 146,500 | N |
| Kelowna | Bellevue Creek - Bridge Rehabilitation | Local Roads, Bridges, and Active Transportation | \$ | 375,000 | Y |
| Kelowna | Sutherland Avenue - Active Transportation Corridor Construction - Gordon Road to Burtch Road | Local Roads, Bridges, and Active Transportation | \$ | 41,030 | N |
| Kelowna | Central Green - Pedestrian Overpass | Local Roads, Bridges, and Active Transportation | \$ | 521,052 | N |
| Kelowna | Okanagan Rail Trail - Connection to Waterfront Park Pathway | Local Roads, Bridges, and Active Transportation | \$ | 3,740 | N |
| Kelowna | Asset Management System - Kelowna | Capacity Building - Asset Management | \$ | 79,419 | N |
| Kelowna | Richter Street Boys & Girls Club - Infrastructure Renewal | Cultural Infrastructure | \$ | 111,400 | Υ |
| Kelowna | Casorso Active Transportation Corridor - Phase 3 - KLO Road to Barrera Road | Local Roads, Bridges, and Active Transportation | \$ | 88,100 | N |
| Kelowna | Knox Mountain Park - Geotechnical Engineering | Disaster Mitigation | \$ | 276,357 | N |
| Kelowna | Redlich Pond Flow Regimes Upgrade | Wastewater | \$ | 33,664 | N |

| Ultimate Recipient | Project Title | Investment Category | Fur | nds Spent | Completed |
|--------------------|---|--|-----|-----------|-----------|
| Kelowna | Abbott Street Protected Bike Lane Extension | Local Roads, Bridges, and Active Transportation | \$ | 1,356,504 | N |
| Kelowna | Rutland Court and Lowland Street - Sidewalks, Frontage, and Urbanization | Local Roads, Bridges, and Active Transportation | \$ | 1,112 | N |
| Kelowna | Raymer Road - Curb, Getter and Sidewalk Installation | Local Roads, Bridges, and Active Transportation | \$ | 70,625 | N |
| Kelowna | Houghton Road - Active Transportation Corridor - Extension | Local Roads, Bridges, and Active Transportation | \$ | 156,923 | N |
| Kelowna | Ethel Street Active Transportation Corridor Detailed Design | Local Roads, Bridges, and Active Transportation | \$ | 3,135 | N |
| Kelowna | Glenmore Road Active Transportation Corridor Routing Study | Capacity Building - Long-Term Infrastructure Planning | \$ | 3,048 | N |
| Kelowna | Frost Road Extension Preliminary Design | Local Roads, Bridges, and Active Transportation | \$ | 7,210 | N |
| Kelowna | Commonwealth Road Upgrade & Extension Conceptual Design | Local Roads, Bridges, and Active Transportation | \$ | 2,340 | N |
| Keremeos | Keremeos Wastewater Treatment Plant Upgrade | Wastewater | \$ | 2,031,213 | N |
| Keremeos | Transportation Plan Update | Capacity Building - Long-Term Infrastructure Planning | \$ | 13,870 | Υ |
| Keremeos | Keremeos Public Works Department - Asset Managment Operating Manual Development | Capacity Building - Asset Management | \$ | 1,625 | N |
| Kimberley | Kimberley Integrated Infrastructure Capital Plan | Capacity Building - Long-Term Infrastructure Planning | \$ | 178,810 | Υ |
| Kimberley | Boundary Street Sewer Line Replacement | Wastewater | \$ | 130,264 | Υ |
| Kitimat-Stikine | Shames Mountain Ski Hill - Facility Upgrades | Recreational Infrastructure | \$ | 327,000 | Υ |
| Kitimat-Stikine | Hazelton Regional Transit - Capital Lease Fees | Public Transit | \$ | 31,294 | Υ |
| Kitimat-Stikine | Dease Lake Airport - Improvement Project | Regional and Local Airports | \$ | 188,155 | N |
| Kitimat | Kitimat - Sidewalks Upgrade - Various Locations | Local Roads, Bridges, and Active Transportation | \$ | 30,251 | N |
| Kootenay Boundary | Community of Boundary - Trails Master Plan | Capacity Building - Long-Term Infrastructure Planning | \$ | 3,760 | N |
| Kootenay Boundary | Beaver Valley Golf Club - Surveillance System Installation | Recreational Infrastructure | \$ | 1,250 | Υ |
| Kootenay Boundary | Westbridge Community Hall - Roof Replacement | Cultural Infrastructure | \$ | 11,175 | Υ |
| Kootenay Boundary | Nine Mile Creek - Drought Management Plan Development | Capacity Building - Long-Term Infrastructure Planning | \$ | 4,340 | N |
| Kootenay Boundary | Casino Road - Watermain Replacement - Phase 3 | Drinking Water | \$ | 50,000 | Υ |
| Kootenay Boundary | Silver City Sporting Facility - Access Road Construction | Recreational Infrastructure | \$ | 28,214 | Υ |
| Kootenay Boundary | Community of Big White - Community Greenhouse Construction | Recreational Infrastructure | \$ | 70,118 | N |
| Kootenay Boundary | Community of Rock Creek - Visitor Information Centre Purchase | Tourism Infrastructure | \$ | 220,000 | Υ |
| Kootenay Boundary | Christina Lake - Visitor Viewing Platform & Boardwalk Construction | Tourism Infrastructure | \$ | 17,005 | N |
| Kootenay Boundary | Champion Lakes Golf Course - Accessibility Upgrades | Recreational Infrastructure | \$ | 37,500 | N |
| Kootenay Boundary | Fruitvale Municipal RV Park - Bocce Pitch Construction | Recreational Infrastructure | \$ | 30,113 | N |
| Ladysmith | Ludlow Road and Rocky Creek Road - Roundabout Upgrades | Local Roads, Bridges, and Active Transportation | \$ | 3,950 | N |
| Ladysmith | Forrest Field Park (Lot 108) - Phase 1 Plan Implementation | Recreational Infrastructure | \$ | 28,098 | N |
| Ladysmith | Official Community Plan Review Phase 1 | Capacity Building - Integrated Community Sustainability Planning | \$ | 180,933 | N |
| Ladysmith | 4th Avenue - Road Improvements | Local Roads, Bridges, and Active Transportation | \$ | 347,232 | N |
| Ladysmith | Storm Master Plan - Old Town Area | Capacity Building - Long-Term Infrastructure Planning | \$ | 18,135 | N |
| Ladysmith | Kin Park - Playground Apparatus Replacement | Recreational Infrastructure | \$ | 61,019 | Υ |
| Lake Country | Lake Country Transit Study | Capacity Building - Long-Term Infrastructure Planning | \$ | 30,859 | N |
| Lake Country | Davidson Road Improvements Construction | Local Roads, Bridges, and Active Transportation | \$ | 279,125 | N |

| Ultimate Recipient | Project Title | Investment Category | Fur | nds Spent | Completed |
|--------------------|--|---|-----|-----------|-----------|
| Lake Country | Okanagan Centre Park Improvements | Recreational Infrastructure | \$ | 82,878 | N |
| Lake Country | Okanagan Centre Beach Trail Improvements | Recreational Infrastructure | \$ | 6,488 | N |
| Lake Country | Oyama Isthmus Park Boat Launch & Swim Area Improvements | Recreational Infrastructure | \$ | 7,955 | N |
| Lake Cowichan | Lake Cowichan Town Hall - Energy Retrofit | Community Energy Systems | \$ | 1,470,588 | Ν |
| Langford | Bear Mountain Artificial Turf Field Installation | Sport Infrastructure | \$ | 513,238 | Ν |
| Langford | Station Avenue Revitalization | Cultural Infrastructure | \$ | 2,133,240 | Υ |
| Langford | Lellum Middle School Artificial Turf and Lights Installation | Sport Infrastructure | \$ | 1,152,340 | Υ |
| Langford | Langford Lake Park - Boardwalk Upgrade - Leigh Road | Recreational Infrastructure | \$ | 256,693 | Υ |
| Langford | Goldstream Avenue - Multi-use Pathways Installation | Local Roads, Bridges, and Active Transportation | \$ | 15,222 | N |
| Langley District | Pavement Overlay & Reconstruction: 248 Street from 16th Avenue to 24th Avenue; 9100 Block 216; 92nd Avenue from 198th Street to 200th Street | Local Roads, Bridges, and Active Transportation | \$ | 17,706 | Υ |
| Langley District | Township of Langley Local Road Improvements - Various Locations | Local Roads, Bridges, and Active Transportation | \$ | 66,257 | Υ |
| Lillooet | Infrastructure Standards Master Plan Update | Capacity Building - Long-Term Infrastructure Planning | \$ | 18,523 | N |
| Lillooet | Asset Management Plan & Long Term Financial Modelling Development | Capacity Building - Asset Management | \$ | 5,850 | N |
| Lillooet | Downton Park - Revitalization | Cultural Infrastructure | \$ | 20,329 | N |
| Logan Lake | Jasper Drive - Road Reconstruction | Local Roads, Bridges, and Active Transportation | \$ | 332,989 | Υ |
| Lumby | White Valley Community Centre - HVAC Mechanical Upgrade | Recreational Infrastructure | \$ | 3,560 | Υ |
| Lumby | Royals Park Washroom Upgrade | Recreational Infrastructure | \$ | 4,513 | Υ |
| Mackenzie | District of Mackenzie - Road Upgrades - Various Locations | Local Roads, Bridges, and Active Transportation | \$ | 140,846 | Υ |
| Maple Ridge | Hammond Road - Multi-use Path Construction | Local Roads, Bridges, and Active Transportation | \$ | 24,990 | N |
| Metchosin | Rocky Point Road - Resurfacing | Local Roads, Bridges, and Active Transportation | \$ | 400,000 | Υ |
| Midway | Midway Community Garden - Greenhouse Installation | Recreational Infrastructure | \$ | 52,506 | Υ |
| Midway | Paving Program - Eholt Street, Cleghorn Street, & Palmerston Avenue | Local Roads, Bridges, and Active Transportation | \$ | 202,494 | Υ |
| Midway | Boundary Expo Recreation Centre - Chiller/Condensing Tower Replacement | Recreational Infrastructure | \$ | 130,734 | Υ |
| Mission | Mission - Pavement Management Program | Local Roads, Bridges, and Active Transportation | \$ | 760,188 | N |
| Mission | 2nd Avenue Transit Exchange Improvements | Public Transit | \$ | 27,455 | N |
| Mission | Fraser River Heritage Park - Trail Upgrades | Recreational Infrastructure | \$ | 12,957 | N |
| Mission | Mission Museum - Roof and Exterior Rehabilitation | Cultural Infrastructure | \$ | 74,000 | N |
| Nakusp | Downtown Revitalization - Phase 3 | Local Roads, Bridges, and Active Transportation | \$ | 142,950 | Υ |
| Nanaimo City | Metral Drive Corridor & Utility Project - Phase 1 (Mostar Road to Turner Road) | Local Roads, Bridges, and Active Transportation | \$ | 17,796 | Υ |
| Nanaimo City | Downtown Cycling Loop Project - Comox Road to Victoria Crescent | Local Roads, Bridges, and Active Transportation | \$ | 15,427 | N |
| Nanaimo City | Fourth Street and Albert Street - Complete Streets (formerly Harewood VIU to Downtown Bikeway Phase 3) | Local Roads, Bridges, and Active Transportation | \$ | 693,800 | N |
| Nanaimo City | Cycling Transportation Improvements - Bowen Road, Morey Road to Caspers Way | Local Roads, Bridges, and Active Transportation | \$ | 24,000 | Υ |
| Nanaimo City | Rotary Bowl - Track Surface Replacement - Phase 1 | Sport Infrastructure | \$ | 53,178 | Υ |
| Nanaimo City | Corporate Asset Management System Implementation | Capacity Building - Asset Management | \$ | 394,628 | N |
| Nanaimo City | Serauxmen Stadium Field - Fencing Replacement | Sport Infrastructure | \$ | 543 | Υ |
| Nanaimo City | Port Theatre - Window Replacement | Cultural Infrastructure | \$ | 148,792 | Υ |

| Ultimate Recipient | Project Title | Investment Category | Fu | nds Spent | Completed |
|--------------------|--|--|----|-----------|-----------|
| Nanaimo City | Beban Park Recreation Centre - Electrical Upgrades | Recreational Infrastructure | \$ | 86,082 | Υ |
| Nanaimo City | Nanaimo Stadium District Upgrades - Phase 1 | Sport Infrastructure | \$ | 1,626,226 | N |
| Nanaimo City | Metral Drive Corridor Phase 2 - Turner Road to Aulds Road | Local Roads, Bridges, and Active Transportation | \$ | 3,544,624 | N |
| Nanaimo City | Sidewalk Construction - 700 Block Haliburton Street | Local Roads, Bridges, and Active Transportation | \$ | 297,760 | N |
| Nanaimo City | Serauxmen Stadium Fence Padding Installation | Sport Infrastructure | \$ | 144,188 | Υ |
| Nanaimo City | Millstone River Pedestrian Bridge Replacement | Local Roads, Bridges, and Active Transportation | \$ | 899 | N |
| Nanaimo City | Maffeo Sutton Park - Playground Equipment Installation - Phase 2 | Recreational Infrastructure | \$ | 230,731 | Υ |
| Nanaimo City | Cottle Lake - Raised Boardwalk Construction | Recreational Infrastructure | \$ | 9,098 | N |
| Nanaimo City | Loudon Park - Improvements | Recreational Infrastructure | \$ | 43,880 | N |
| Nanaimo City | Marie Davidson Bike Park Construction | Sport Infrastructure | \$ | 28,889 | N |
| Nanaimo City | Estevan Road Utilities and Cycling Improvements | Local Roads, Bridges, and Active Transportation | \$ | 702 | N |
| Nanaimo City | Albert Street and Fourth Street - Complete Street and Utility Upgrades - Phase 2 | Local Roads, Bridges, and Active Transportation | \$ | 158,476 | N |
| Nanaimo City | Seabold Road and Ptarmigan Road - Intersection Storm Sewer Upgrade | Wastewater | \$ | 476,362 | N |
| Nanaimo RD | Gabriola Village Trail - Development and Construction | Local Roads, Bridges, and Active Transportation | \$ | 9,585 | N |
| Nanaimo RD | Meadowood Community Recreation Centre Construction | Recreational Infrastructure | \$ | 225,568 | N |
| Nanaimo RD | Electoral Area B Huxley Park Upgrade | Recreational Infrastructure | \$ | 180,705 | N |
| Nanaimo RD | Little Qualicum Hall - Upgrades | Recreational Infrastructure | \$ | 5,292 | N |
| Nanaimo RD | Lighthouse Community Centre Infrastructure Upgrades | Cultural Infrastructure | \$ | 21,254 | N |
| Nanaimo RD | Jack Bagley Community Park Phase 1 Development | Recreational Infrastructure | \$ | 582,052 | N |
| Nanaimo RD | Electoral Area C Anders Dorrits Park Development | Recreational Infrastructure | \$ | 175,279 | N |
| Nanaimo RD | Electoral Area G Kincade Pump Station | Wastewater | \$ | 115,717 | Υ |
| Nanaimo RD | Electoral Area F Errington Community Park Improvements | Recreational Infrastructure | \$ | 563,521 | N |
| Nanaimo RD | Electoral Area G Active Transportation Official Community Plan | Capacity Building - Integrated Community Sustainability Planning | \$ | 12,337 | Υ |
| Nanaimo RD | Electoral Area G Sandpiper Water System Quality Improvements | Drinking Water | \$ | 210,103 | N |
| Nanaimo RD | Water System Analysis in the French Creek Water Region | Capacity Building - Long-Term Infrastructure Planning | \$ | 17,706 | N |
| Nanaimo RD | Descanso Bay - Emergency Wharf Replacement | Tourism Infrastructure | \$ | 26,802 | N |
| Nanaimo RD | Meadow Way Community Park Playground & Nature Walk Construction | Recreational Infrastructure | \$ | 92,034 | N |
| Nanaimo RD | Extension Miners Park Coal Cart Construction | Recreational Infrastructure | \$ | 140,121 | N |
| Nanaimo RD | Lions Park - Development and Construction | Recreational Infrastructure | \$ | 205,663 | N |
| Nanaimo RD | Coombs-Hilliers Volunteer Fire Department Upgrades | Fire Halls and Fire Stations | \$ | 50,000 | Υ |
| Nanaimo RD | Boultbee Community Park Development | Recreational Infrastructure | \$ | 158,065 | N |
| Nanaimo RD | Columbia Drive Community Park Restoration | Recreational Infrastructure | \$ | 8,911 | N |
| Nanaimo RD | Community of Gabriola Island - Public Transit Bus Repairs | Public Transit | \$ | 30,000 | Υ |
| Nelson | City of Nelson Water Master Plan Supplementary Sources | Drinking Water | \$ | 1,559,672 | N |
| Nelson | 2022 Road Rehabilitation - Various Locations | Local Roads, Bridges, and Active Transportation | \$ | 710,661 | Y |
| Nelson | Stormwater Drainage Installation | Wastewater | \$ | 163,050 | Υ |
| New Denver | Denver Siding Water Quality Upgrade | Drinking Water | \$ | 481,805 | Υ |
| New Denver | Village of New Denver - Paving Upgrades - Various Locations | Local Roads, Bridges, and Active Transportation | \$ | 50,000 | Υ |
| New Denver | Village of New Denver Water Well Relocation | Drinking Water | \$ | 175,555 | N |

| Ultimate Recipient | Project Title | Investment Category | Funds Spent | Completed |
|--------------------|--|--|-------------|-----------|
| New Hazelton | Upper Skeena Recreation Centre - Heart of Hazeltons | Recreational Infrastructure | \$ 40,000 | Υ |
| New Westminster | Crosstown Greenway Construction | Local Roads, Bridges, and Active Transportation | \$ 279,974 | N |
| North Coast RD | Electoral Area D Landfill - Progressive Closure and Capping | Solid Waste | \$ 14,367 | N |
| North Coast RD | Regional Solid Waste Management Plan | Capacity Building - Long-Term Infrastructure Planning | \$ 120,696 | N |
| North Coast RD | Island Solid Waste Service - Landfill Gas Flare Installation | Solid Waste | \$ 46,733 | Y |
| North Coast RD | Prince Rupert Gymnastics Association Building - Insulation Installation | Community Energy Systems | \$ 20,000 | Y |
| North Coast RD | Community of Sandspit - Solid Waste Collection Truck Acquisition | Solid Waste | \$ 50,000 | N |
| North Cowichan | Arthur Street to Coronation Street Water Main Replacement | Drinking Water | \$ 66,596 | N |
| North Cowichan | Ford Road and Drinkwater Road Improvements | Local Roads, Bridges, and Active Transportation | \$ 411,839 | Y |
| North Cowichan | Bannon Creek Reservoir Power Supply Upgrade | Drinking Water | \$ 100,000 | Υ |
| North Cowichan | Heritage Road Erosion Repair and Riprap Installation | Wastewater | \$ 149,886 | Y |
| North Cowichan | Adelaide Street Sidewalk Construction | Local Roads, Bridges, and Active Transportation | \$ 46,419 | N |
| North Cowichan | Kinsmen Beach Storm Main Lining Upgrade | Wastewater | \$ 65,720 | Υ |
| North Cowichan | Gibbins Road at Menzies Road Culvert Replacement | Wastewater | \$ 84,121 | Υ |
| North Cowichan | Gibbins Road and Vimy Road Culvert Replacement | Wastewater | \$ 48,872 | . Y |
| North Cowichan | Genoa Bay Road at Maple Bay Marina Culvert Replacement | Wastewater | \$ 65,022 | . N |
| North Cowichan | South End Fire Hall Truck Bay Roof Upgrade | Fire Halls and Fire Stations | \$ 160,000 | N |
| North Cowichan | Crofton Waterfront Slope Failure Mitigation and Riprap Installation | Wastewater | \$ 115,988 | Y |
| North Cowichan | Lakes Road - Bridge Upgrade | Local Roads, Bridges, and Active Transportation | \$ 84,954 | N |
| North Cowichan | Adelaide Outfall Repair and Riprap Installation | Wastewater | \$ 100,018 | Y |
| North Okanagan | Royals Park Picnic Shelter Construction | Recreational Infrastructure | \$ 33,349 | Υ |
| North Okanagan | Cools Pond Viewing Platform Upgrade | Recreational Infrastructure | \$ 12,410 | Υ |
| North Okanagan | Grindrod Water Utility Standby Power Generator and Distribution Metering | Drinking Water | \$ 4,998 | N |
| North Okanagan | BX Ranchlands Agriculture Education and Extension Development Plan | Capacity Building - Integrated Community Sustainability Planning | \$ 57,995 | Y |
| North Okanagan | White Valley Parks, Recreation and Culture Master Plans | Capacity Building - Long-Term Infrastructure Planning | \$ 3,174 | N |
| North Okanagan | Electoral Area F Local Parks Master Plan | Capacity Building - Long-Term Infrastructure Planning | \$ 12,484 | N |
| North Okanagan | Keddleston Groundwater Study - Phase 3 | Capacity Building - Long-Term Infrastructure Planning | \$ 46,573 | N |
| North Okanagan | Black Rock Park Trail Development | Recreational Infrastructure | \$ 11,456 | Y |
| North Okanagan | Wastewater Recovery - Electoral Areas B and C Residential Infill Plan | Capacity Building - Long-Term Infrastructure Planning | \$ 10,149 | N |
| North Okanagan | Zoning Bylaw Review and Update | Capacity Building - Integrated Community Sustainability Planning | \$ 23,147 | N |
| North Okanagan | Mabel Lake Sewer System - Back-up Generator Installation | Wastewater | \$ 5,527 | N |
| North Okanagan | White Valley Community Centre - HVAC Mechanical Upgrade | Recreational Infrastructure | \$ 4,290 | Y |
| North Okanagan | Royals Park Washroom Upgrade | Recreational Infrastructure | \$ 5,471 | Υ |
| North Okanagan | Boys and Girls Club - HVAC and Window Replacement | Community Energy Systems | \$ 22,645 | Y |
| North Okanagan | BX Creek Trail Construction - Forsberg Road to Sovereign Road | Recreational Infrastructure | \$ 12,024 | N |
| North Okanagan | Hanson Park Flood Mitigation Works | Wastewater | \$ 29,354 | . Y |
| North Okanagan | Monashee Community Co-op Building Renovation | Cultural Infrastructure | \$ 35,000 | N |
| North Okanagan | Mid Shuswap River and Bessette Creek Three-Year Water Quality | Capacity Building - Integrated Community Sustainability | \$ 4,209 | N |
| Two tin Okanayan | Monitoring Program | Planning | Ψ 4,203 | IN IN |

| Ultimate Recipient | Project Title | Investment Category | Funds | Spent | Completed |
|--------------------------|---|--|-------|----------|-----------|
| North Okanagan | Cherryville Three-Year Water Quality Monitoring Program | Capacity Building - Integrated Community Sustainability Planning | \$ | 3,360 | N |
| North Okanagan | Silver Star Water Dam Safety Reviews | Capacity Building - Long-Term Infrastructure Planning | \$ | 60,000 | Υ |
| North Okanagan | BX Community Park Fencing Upgrades | Recreational Infrastructure | \$ | 7,623 | Υ |
| North Okanagan | N'Kwala Park - Soccer Net Replacement | Sport Infrastructure | \$ | 7,427 | Υ |
| North Okanagan | Community Structural Protection Plans - Waterflow Mapping | Capacity Building - Long-Term Infrastructure Planning | \$ | 5,931 | Υ |
| North Okanagan | Bridge Educational Society - Nature Trail Network | Recreational Infrastructure | \$ | 35,000 | N |
| North Okanagan | Lumby Museum Outdoor Viewing Shed Upgrade | Cultural Infrastructure | \$ | 18,000 | Υ |
| North Okanagan | Hanson Park - Skateboard Park Upgrade | Recreational Infrastructure | \$ | 8,500 | Υ |
| North Okanagan | Cherryville Community Hall - Septic System Replacement | Cultural Infrastructure | \$ | 25,000 | Υ |
| North Saanich | McDonald Park Road Multi-Use Path | Local Roads, Bridges, and Active Transportation | \$ | 43,038 | N |
| North Saanich | 2022 Sidewalk Construction - McDonald Park Road | Local Roads, Bridges, and Active Transportation | \$ | 86,575 | Υ |
| North Saanich | 2019 Drainage Master Plan Update | Capacity Building - Long-Term Infrastructure Planning | \$ | 30,366 | N |
| North Vancouver City | Paving Works on Unit Block - 200 Forbes Avenue and 200-300 Blocks of West Esplanade | Local Roads, Bridges, and Active Transportation | \$ | 223,359 | Υ |
| North Vancouver District | Ranger Avenue - Road Rehabilitation | Local Roads, Bridges, and Active Transportation | \$ | 163,494 | Υ |
| North Vancouver District | Underwood Avenue - Road Rehabilitation | Local Roads, Bridges, and Active Transportation | \$ | 163,214 | Υ |
| Northern Rockies | Fort Nelson Heritage Museum - Building Expansion | Cultural Infrastructure | \$ | 326,049 | N |
| Oak Bay | District of Oak Bay - Capital Road Rehabilitation | Local Roads, Bridges, and Active Transportation | \$ 1 | ,104,139 | N |
| Oak Bay | Oak Bay Recreation Centre Roofing | Recreational Infrastructure | \$ 1 | ,904,363 | Υ |
| Okanagan-Similkameen | Solids Processing at the Okanagan Falls Wastewater Treatment Plant | Wastewater | \$ 1 | ,388,720 | N |
| Okanagan-Similkameen | Olalla Water System Emergency Generator Installation | Drinking Water | \$ | 23,948 | Υ |
| Okanagan-Similkameen | Similkameen Rail Trail Construction | Recreational Infrastructure | \$ | 75,000 | N |
| Okanagan-Similkameen | Willowbrook Water Well Head Protection & Reservoir Design | Drinking Water | \$ | 43,780 | N |
| Okanagan-Similkameen | Centennial Park Washroom Construction | Recreational Infrastructure | \$ | 6,984 | N |
| Okanagan-Similkameen | Community of Naramata Liquid Waste Management Plan | Capacity Building - Long-Term Infrastructure Planning | \$ | 8,771 | N |
| Okanagan-Similkameen | Manitou Park Upgrades - Part 1 | Recreational Infrastructure | \$ | 82,780 | N |
| Okanagan-Similkameen | Chain Lake Dam Safety Upgrade | Disaster Mitigation | \$ | 60,062 | N |
| Okanagan-Similkameen | Tulameen Park Development Plan | Recreational Infrastructure | \$ | 400 | N |
| Okanagan-Similkameen | Pioneer Park Enhancement | Recreational Infrastructure | \$ | 7,393 | N |
| Okanagan-Similkameen | Osoyoos Lake Park - Bear Proof Bin Installation | Recreational Infrastructure | \$ | 2,478 | Υ |
| Okanagan-Similkameen | Osoyoos Lake Pedestrian Rehabilitation - Phase 2 | Recreational Infrastructure | \$ | 151,669 | N |
| Okanagan-Similkameen | Cedar Street - Lift Station Generator Replacement | Wastewater | \$ | 81,530 | Υ |
| Okanagan-Similkameen | Community of Okanagan Falls - Sewer Master Plan Development | Capacity Building - Long-Term Infrastructure Planning | \$ | 12,381 | N |
| Okanagan-Similkameen | Meadow Valley Aquifer Capacity Assessment | Capacity Building - Long-Term Infrastructure Planning | \$ | 80,348 | N |
| Okanagan-Similkameen | Spirit Park - Master Plan Development | Capacity Building - Long-Term Infrastructure Planning | \$ | 9,590 | N |
| Okanagan-Similkameen | Spirit Park - Multi-use Court Resurfacing | Recreational Infrastructure | \$ | 34,523 | N |
| Okanagan-Similkameen | Wharf Park - Structural Assessment | Recreational Infrastructure | \$ | 15,258 | Υ |
| Okanagan-Similkameen | Wharf Park - Expansion and Development | Recreational Infrastructure | \$ | 12,180 | N |
| Okanagan-Similkameen | Kaleden Hotel Park - Development Plan | Capacity Building - Long-Term Infrastructure Planning | \$ | 4,840 | N |
| Okanagan-Similkameen | Sun Bowl Arena - Zamboni Purchase | Sport Infrastructure | \$ | 60,028 | Υ |

| Ultimate Recipient | Project Title | Investment Category | Funds | s Spent | Completed |
|----------------------|---|--|-------|---------|-----------|
| Okanagan-Similkameen | Kobau Park - Master Plan Development | Capacity Building - Long-Term Infrastructure Planning | \$ | 22,618 | Υ |
| Okanagan-Similkameen | Oliver Community Hall - Flooring Replacement | Cultural Infrastructure | \$ | 60,000 | Υ |
| Okanagan-Similkameen | Oliver Recreation Center and Arena - Washroom Upgrade | Recreational Infrastructure | \$ | 25,000 | Υ |
| Okanagan-Similkameen | Mariposa Park Development Plan | Capacity Building - Long-Term Infrastructure Planning | \$ | 19,591 | N |
| Okanagan-Similkameen | Pioneer Park Septic System Installation | Recreational Infrastructure | \$ | 66,828 | Υ |
| Okanagan-Similkameen | Pioneer Park - Waterfront Restoration | Recreational Infrastructure | \$ | 2,000 | N |
| Okanagan-Similkameen | Tulameen Volunteer Fire Hall - Upgrades | Fire Halls and Fire Stations | \$ | 33,498 | N |
| Okanagan-Similkameen | Princeton Fire Hall - Ventilation Upgrade | Fire Halls and Fire Stations | \$ | 24,182 | Υ |
| Okanagan-Similkameen | Keremeos Irrigation District - Drinking Water Pump Electrical Upgrade | Drinking Water | \$ | 100,000 | Υ |
| Okanagan-Similkameen | Manitou Park Upgrades - Part 2 | Recreational Infrastructure | \$ | 13,612 | Υ |
| Okanagan-Similkameen | Community of Coalmont - Parks Master Plan Development | Capacity Building - Integrated Community Sustainability Planning | \$ | 207 | N |
| Okanagan-Similkameen | White Sands Beach - Campground Development | Recreational Infrastructure | \$ | 49,500 | Υ |
| Oliver | Station Street Rehabilitation - Phase 2 | Local Roads, Bridges, and Active Transportation | \$ | 312,875 | Υ |
| Parksville | Memorial Avenue Road Upgrades and Downtown Community Gathering Plaza | Local Roads, Bridges, and Active Transportation | \$ | 515,000 | Υ |
| Peace River | Community of Rolla - Dyke Decommissioning Long-term Infrastructure Plan | Capacity Building - Long-Term Infrastructure Planning | \$ | 37,929 | Υ |
| Peace River | Rolla Sewer System Upgrades & Municipal Wastewater Compliance Assessment | Wastewater | \$ | 476,125 | N |
| Peace River | Clearview Arena Society Ventilation System Installation | Sport Infrastructure | \$ | 182,481 | N |
| Peace River | Moberly Lake Fire Hall - Tracked Exhaust Removal System Installation | Fire Halls and Fire Stations | \$ | 118,491 | N |
| Peace River | Chilton Subdivision Sewer System - 2022 Capital Upgrades | Wastewater | \$ | 186,190 | Υ |
| Peace River | Harper Imperial Sewer System - 2022 Capital Upgrade | Wastewater | \$ | 264,200 | Υ |
| Peace River | Pine Valley Seniors Association - Kitchen Renovation | Cultural Infrastructure | \$ | 45,032 | Ν |
| Peace River | Friesen Sewer System - Upgrades | Wastewater | \$ | 123,500 | Υ |
| Peace River | Rolla Sewer Sysytem - Upgrades | Wastewater | \$ | 193,633 | N |
| Peace River | Jackfish Community Hall Critical Upgrades | Cultural Infrastructure | \$ | 1,981 | N |
| Peace River | Upper Halfway Community Hall Critical Upgrades | Cultural Infrastructure | \$ | 6,981 | Ν |
| Peace River | Cache Creek Community Hall Critical Upgrades | Cultural Infrastructure | \$ | 6,981 | Υ |
| Peace River | Golata Creek Community Hall Critical Upgrades | Cultural Infrastructure | \$ | 12,259 | Υ |
| Peace River | Moberly Lake Community Association Energy Efficient Furnace Installation | Community Energy Systems | \$ | 13,839 | Υ |
| Peace River | Kelly Lake Sewer System Upgrades | Wastewater | \$ | 67,090 | Υ |
| Peachland | Trepanier Creek Interconnect | Drinking Water | \$ | 735,004 | Υ |
| Peachland | Princeton Avenue - Pedestrian Improvement Plan Development | Capacity Building - Long-Term Infrastructure Planning | \$ | 13,575 | Υ |
| Peachland | Storm Water Infrastructure Improvements - Lipsett Avenue | Wastewater | \$ | 98,021 | Υ |
| Peachland | Heritage Park Improvements - Spray Park | Recreational Infrastructure | \$ | 11,804 | Υ |
| Peachland | Firehall Replacement Planning Pre-Construction Drawings | Fire Halls and Fire Stations | \$ | 131,835 | Υ |
| Penticton | Penticton Trade and Convention Centre Mechanical Upgrades & Roof Upgrades | Tourism Infrastructure | \$ | 32,850 | N |

| Ultimate Recipient | Project Title | Investment Category | Eue | ds Spent | Completed | |
|--------------------|---|--|-----|-----------|-----------|--|
| Oitimate Recipient | | investment Category | run | ias spent | Completed | |
| Penticton | Intersection and Road Marking Improvements for Fairview Road and the Intersections of Wade Avenue & Ellis Street and Government Avenue & Dawson Avenue | Local Roads, Bridges, and Active Transportation | \$ | 285,742 | Υ | |
| Penticton | South Okanagan Events Center Complex: Okanagan Hockey School Training Rink - Refrigeration Control Panel Replacement | Sport Infrastructure | \$ | 39,264 | Υ | |
| Penticton | Penticton South Okanagan Events Center - Legacy Point of Sale Enhancement | Tourism Infrastructure | \$ | 13,499 | N | |
| Penticton | Penticton Parkway 2 Ball Field - Outfield Fence Expansion | Recreational Infrastructure | \$ | 86,119 | Υ | |
| Penticton | Penticton Pavement Management: Rehabilitation of Main Street, Dartmouth Road, and Fairview Road | Local Roads, Bridges, and Active Transportation | \$ | 241,310 | Υ | |
| Penticton | Sidewalks, Curbs and Gutter Expansion along Churchill Avenue and Traffic Calming Enhancements at Various Locations in Penticton - Phase 1 | Local Roads, Bridges, and Active Transportation | \$ | 188,353 | Υ | |
| Penticton | Intersection and Road Marking Improvements for Duncan Avenue | Local Roads, Bridges, and Active Transportation | \$ | 74,999 | Υ | |
| Penticton | Penticton Pavement Management: Rehabilitation of Sections of Warren Avenue and Skaha Lake Road | Local Roads, Bridges, and Active Transportation | \$ | 232,716 | N | |
| Penticton | Penticton Cleland Community Theatre - Audio and Visual Upgrades | Cultural Infrastructure | \$ | 266,396 | N | |
| Penticton | Building Improvements at the Penticton Library and Museum | Cultural Infrastructure | \$ | 23,744 | N | |
| Penticton | Public Washroom Enhancements at Okanagan Lake Park and Riverside Park | Recreational Infrastructure | \$ | 190,955 | N | |
| Penticton | S.S. Sicamous Heritage Site - Irrigation and Landscaping to Improvements | Cultural Infrastructure | \$ | 4,872 | N | |
| Penticton | Sidewalks, Curbs and Gutter Expansion along Atkinson Street and Traffic Calming Enhancements: Bulb Outs and Travel Lane Narrowing at Various Locations in Penticton | Local Roads, Bridges, and Active Transportation | \$ | 179,113 | N | |
| Pitt Meadows | Pitt Meadows Family Recreation Centre - Roof Replacement | Recreational Infrastructure | \$ | 8,249 | N | |
| Pitt Meadows | Pitt Meadows Active Transportation Improvements - Various Locations | Local Roads, Bridges, and Active Transportation | \$ | 15,000 | Υ | |
| Port Alberni | Melrose Street - 6th Avenue to 8th Avenue Paving & Storm Improvements | Wastewater | \$ | 413,582 | Υ | |
| Port Alberni | 6th Avenue - Argyle Street to Angus Street - Storm/Sewer Separation and Street Renewal | Wastewater | \$ | 488,896 | Υ | |
| Port Alberni | Glenwood Sport Centre - Boiler Replacement | Sport Infrastructure | \$ | 60,000 | Υ | |
| Port Alice | Village of Port Alice - Streetlight Replacement - Various Locations | Community Energy Systems | \$ | 18,949 | N | |
| Port Alice | Village of Port Alice - Water Well Refurbishment | Drinking Water | \$ | 123,393 | N | |
| Port Alice | Village of Port Alice Official Community Plan Update | Capacity Building - Integrated Community Sustainability Planning | \$ | 12,558 | N | |
| Port Coquitlam | McAllister Avenue Improvements | Local Roads, Bridges, and Active Transportation | \$ | 377,860 | Υ | |
| Port Edward | Sunset Drive - Road Rehabilitaion | Local Roads, Bridges, and Active Transportation | \$ | 78,434 | Υ | |
| Port McNeill | Port McNeill Municipal Dock and Ramp Replacement | Recreational Infrastructure | \$ | 585,772 | N | |
| Port Moody | Shoreline Trail Sanitary Sewer and Trail Upgrade | Wastewater | \$ | 162,836 | N | |
| Powell River City | Protected Intersection Construction - Mason Street at Duncan Street | Local Roads, Bridges, and Active Transportation | \$ | 20,378 | N | |
| Powell River City | Powell River #1 Fire Hall Renovations | Fire Halls and Fire Stations | \$ | 29,485 | N | |

| Ultimate Recipient | Project Title | Investment Category | Funds | s Spent | Completed |
|--------------------|---|--|-------|-----------|-----------|
| Powell River City | Transit Bus Shelter Installation - Cranberry Street at Manson Street | Public Transit | \$ | 11,960 | N |
| Powell River City | Recreation Complex HVAC Controls and System Upgrades | Community Energy Systems | \$ | 12,545 | Ν |
| Powell River City | Recreation Complex Boiler Room - Water Control Valve Replacement | Sport Infrastructure | \$ | 9,134 | N |
| Powell River City | Pole-Mounted Speed Display Signs Installation - Recreation Complex | Local Roads, Bridges, and Active Transportation | \$ | 7,934 | Υ |
| Powell River City | Powell Lake Seaplane Terminal Docks Upgrade | Local Roads, Bridges, and Active Transportation | \$ | 131,169 | Υ |
| Powell River City | Recreation Complex Oil Separators Upgrade | Sport Infrastructure | \$ | 66,815 | N |
| Powell River City | Climate Change Mitigation and Adaptation Committee Development | Capacity Building - Integrated Community Sustainability Planning | \$ | 4,710 | Υ |
| Prince George | Storm Water Drainage - Pond and Outfall Renewal | Wastewater | \$ | 22,028 | Υ |
| Prince George | City of Prince George - Drainage Improvements - Various Locations | Wastewater | \$ | 14,832 | Υ |
| Prince George | Varsity Creek Erosion Mitigation at 5580 Simon Fraser Avenue | Wastewater | \$ | 972,784 | Υ |
| Prince George | Shane Lake Dam Renewal and New Access Road Construction | Local Roads, Bridges, and Active Transportation | \$ | 355,048 | Υ |
| Prince George | Ball & Sports Field Renewal to Rotary Baseball Field, Freeman Park, and Masich Place Stadium | Sport Infrastructure | \$ | 200,000 | Υ |
| Prince George | Off-Leash Parks Construction | Recreational Infrastructure | \$ | 5,840 | Υ |
| Prince George | City of Prince George - Sidewalk Rehabilitation - Various Locations | Local Roads, Bridges, and Active Transportation | \$ | 1,000,000 | Υ |
| Prince George | Recreation Trails Rehabilitation - Various Locations | Recreational Infrastructure | \$ | 293,771 | Υ |
| Prince George | Playground Replacements at Heather Park, Seymour Park, St John Park, and Paddlewheel Park. | Recreational Infrastructure | \$ | 238,912 | Υ |
| Prince George | Park Washroom Refurbishment | Recreational Infrastructure | \$ | 562,223 | Υ |
| Prince George | Prince George Playhouse - Rigging Upgrade | Cultural Infrastructure | \$ | 5,800 | N |
| Prince George | New Sidewalk Construction - Various Locations | Local Roads, Bridges, and Active Transportation | \$ | 100,000 | Υ |
| Prince George | Stormwater Drainage - System Renewal | Wastewater | \$ | 283,855 | Υ |
| Prince George | 7th Avenue and Dominion Street Signalization | Local Roads, Bridges, and Active Transportation | \$ | 3,769 | N |
| Prince George | Rainbow Park Irrigation Installation | Recreational Infrastructure | \$ | 27,951 | N |
| Prince George | Connaught Park Enhancement | Recreational Infrastructure | \$ | 51,418 | Υ |
| Prince George | Foothills - 18th Avenue Roundabout Construction | Local Roads, Bridges, and Active Transportation | \$ | 80,141 | N |
| Prince Rupert | Prince Rupert Landfill Expansion Phase 3 Additional Leachate Pond Construction | Solid Waste | \$ | 1,000,000 | Υ |
| Princeton | Tulameen Road Improvements | Local Roads, Bridges, and Active Transportation | \$ | 52,800 | Υ |
| Princeton | Old Merritt Road Paving | Local Roads, Bridges, and Active Transportation | \$ | 155,340 | Υ |
| Princeton | Access Road Paving - Princeton Centennial Pool | Local Roads, Bridges, and Active Transportation | \$ | 23,480 | Υ |
| Princeton | Vernon Avenue - Intersection Improvement | Local Roads, Bridges, and Active Transportation | \$ | 4,144 | Υ |
| Powell River RD | Resource Recovery Centre Redevelopment | Brownfield Redevelopment | \$ | 955,039 | N |
| Powell River RD | 2022 Asset Valuation and Condition Assessment | Capacity Building - Asset Management | \$ | 30,000 | Υ |
| Powell River RD | Drinking Water Conservation Project - Bulk Water Collection, Storage, & Refill Station - Installation | Drinking Water | \$ | 49,628 | N |
| Powell River RD | Northside Fire Hall - New Hall Construction | Fire Halls and Fire Stations | \$ | 42,691 | Υ |
| Powell River RD | Lund Sewer Waste Water Master Plan | Capacity Building - Long-Term Infrastructure Planning | \$ | 5,323 | N |
| Quesnel | Quesnel and District Arts and Recreation Centre - Bike Park & Trails Construction | Recreational Infrastructure | \$ | 39,037 | N |

| Ultimate Recipient | Project Title | Investment Category | Fur | nds Spent | Completed |
|--------------------|---|--|-----|-----------|-----------|
| Quesnel | Quesnel Landfill - Berm Construction | Solid Waste | \$ | 465,974 | N |
| Quesnel | West Fraser Timber Park - Pickleball/Tennis Court - Lighting Addition | Sport Infrastructure | \$ | 71,485 | Υ |
| Quesnel | Quesnel and District Arts and Recreation Centre - Bike Park & Trails Construction - Phase 2 | Recreational Infrastructure | \$ | 315,312 | N |
| Quesnel | Quesnel Riverfront Trail System Upgrades | Recreational Infrastructure | \$ | 73,211 | Υ |
| Quesnel | City of Quesnel - Lebourdais Park Upgrades | Recreational Infrastructure | \$ | 84,882 | N |
| Quesnel | Quesnel Downtown RV Park and Campground - Construction | Tourism Infrastructure | \$ | 203,237 | N |
| Radium Hot Springs | 2021 Road Resurfacing - Various Locations | Local Roads, Bridges, and Active Transportation | \$ | 141,115 | Υ |
| Radium Hot Springs | Highway 93 Lighting Upgrade | Local Roads, Bridges, and Active Transportation | \$ | 25,882 | Υ |
| Revelstoke | Integrated Community Sustainability Plan into an updated Official Community Plan | Capacity Building - Integrated Community Sustainability Planning | \$ | 103,495 | Υ |
| Revelstoke | City of Revelstoke - Road Rehabilitation - Various Locations | Local Roads, Bridges, and Active Transportation | \$ | 250,000 | N |
| Revelstoke | Airport Way - Mutli-use Pathway Installation | Local Roads, Bridges, and Active Transportation | \$ | 116,000 | Υ |
| Revelstoke | Energy Reduction Projects - Public Works Buildings | Community Energy Systems | \$ | 20,850 | N |
| Richmond | Electrical Power Capacity Design for Shore Power and Electrical Vehicle Charging | Community Energy Systems | \$ | 23,762 | Υ |
| Richmond | Public Electric Vehicle Charging Expansion | Community Energy Systems | \$ | 235,016 | Υ |
| Richmond | Fleet Electrical Charging Infrastructure Installations | Community Energy Systems | \$ | 3,392 | N |
| Richmond | Streetlight LED Upgrade - Phase 4 | Community Energy Systems | \$ | 4,000 | Υ |
| Rossland | Star Gulch Reservoir and Dam Improvements | Drinking Water | \$ | 443,912 | N |
| Rossland | Third Avenue Infrastructure Upgrade | Local Roads, Bridges, and Active Transportation | \$ | 400,000 | N |
| Saanich | Saanich Commonwealth Place - Mechanical System Replacement | Recreational Infrastructure | \$ | 427,652 | N |
| Saanich | Shelbourne Street - Road Improvements | Local Roads, Bridges, and Active Transportation | \$ | 34,474 | N |
| Saanich | Intersection Upgrade - West Saanich Road, Prospect Lake Road, and Sparton Road | Local Roads, Bridges, and Active Transportation | \$ | 3,360,671 | N |
| Saanich | Shelbourne Transportation Corridor Plan Development - Phase 2 | Local Roads, Bridges, and Active Transportation | \$ | 62,994 | N |
| Saanich | Shelbourne Phase 1 Construction | Local Roads, Bridges, and Active Transportation | \$ | 597,561 | N |
| Saanich | Pavement Enhancements - Various Locations | Local Roads, Bridges, and Active Transportation | \$ | 781,312 | N |
| Saanich | Gorge Road - Drain Improvements | Wastewater | \$ | 512,800 | N |
| Saanich | Vanalman Road and Colquitz Creek - Culvert Replacements and Road Improvements | Local Roads, Bridges, and Active Transportation | \$ | 1,232,000 | N |
| Saanich | Gorge Road Sidewalk and Bike Lane Installation | Local Roads, Bridges, and Active Transportation | \$ | 310,000 | N |
| Saanich | Shelbourne Street - Drain Installation - Construction Phase 2 | Local Roads, Bridges, and Active Transportation | \$ | 684,600 | N |
| Saanich | Shelbourne St Phase 2 Transportation Construction | Local Roads, Bridges, and Active Transportation | \$ | 353,002 | N |
| Saanich | Burnside Road West Road Improvement | Local Roads, Bridges, and Active Transportation | \$ | 730,540 | Υ |
| Saanich | Shelbourne Street Transportation Improvements - Phase 3 Design | Local Roads, Bridges, and Active Transportation | \$ | 93,650 | N |
| Salmo | Wastewater Treatment Plant Upgrade | Wastewater | \$ | 279,403 | N |
| Salmo | Lion's Park - Equipment Storage Facility Upgrade | Recreational Infrastructure | \$ | 100,000 | N |
| Salmo | Eerie Creek Dike - Assessment and Improvements | Disaster Mitigation | \$ | 50,000 | Υ |
| Salmo | Salmo Cemetery - Enhancements | Cultural Infrastructure | \$ | 13,000 | Υ |
| Salmo | Village of Salmo - Sidewalk Reconstruction - Various Locations | Local Roads, Bridges, and Active Transportation | \$ | 15,000 | Υ |

| Ultimate Recipient | Project Title | Investment Category | Funds S | oent | Completed |
|--------------------|---|---|---------|--------|-----------|
| Salmo | Village of Salmo - Paving Upgrades - Various Locations | Local Roads, Bridges, and Active Transportation | \$ | 30,000 | Y |
| Salmon Arm | Ross Street Underpass - Construction | Local Roads, Bridges, and Active Transportation | \$ 5,3 | 92,912 | N |
| Salmon Arm | 20 Avenue NE Reconstruction | Local Roads, Bridges, and Active Transportation | \$ | 81,604 | Υ |
| Salmon Arm | Shuswap Street Sidewalk Replacement | Local Roads, Bridges, and Active Transportation | \$ 1 | 00,000 | Υ |
| Sayward | Newcastle Dam Decommissioning | Drinking Water | \$ 1 | 41,690 | Υ |
| Sayward | Water Master Plan and Sewage Capacity Study | Capacity Building - Long-Term Infrastructure Planning | \$ | 35,000 | Υ |
| Sechelt | Wharf Avenue Sidewalk - Phase 1 - Design | Local Roads, Bridges, and Active Transportation | \$ | 8,787 | Υ |
| Sechelt | Sechelt Airport - Expansion and Resurfacing - Phase 1 and 2 | Regional and Local Airports | \$ | 15,150 | Υ |
| Sechelt | Bike Loop Expansion - Reef Road, Shoal Way, Lighthouse Avenue | Local Roads, Bridges, and Active Transportation | \$ | 34,829 | N |
| Sechelt | Sechelt Airport - Runway Lighting Upgrade | Regional and Local Airports | \$ 2 | 41,538 | N |
| Sechelt | Wharf Ave Sidewalk - Phase 2 - Construction | Local Roads, Bridges, and Active Transportation | \$ | 33,167 | Υ |
| Sechelt | District Wide Transportation Planning Study | Capacity Building - Long-Term Infrastructure Planning | \$ 1 | 03,550 | N |
| Sechelt | Arterial Road Improvements - Norwest Bay Road | Local Roads, Bridges, and Active Transportation | \$ 2 | 51,595 | Υ |
| Sicamous | Sicamous Solsqua Bridge Replacement | Local Roads, Bridges, and Active Transportation | \$ 2,0 | 07,613 | Υ |
| Sicamous | Sicamous Narrows Flood Protection Plan | Capacity Building - Long-Term Infrastructure Planning | \$ | 17,274 | Υ |
| Sidney | Sidney Wharf Fishing Pier Upgrade | Recreational Infrastructure | \$ | 53,067 | N |
| Sidney | Downtown Sidney - Covered Bike Storage Installation | Local Roads, Bridges, and Active Transportation | \$ | 4,375 | Υ |
| Sidney | Brethourpark Way - Curb, Gutter & Sidewalk Installation | Local Roads, Bridges, and Active Transportation | \$ | 20,100 | Υ |
| Sidney | Eastview and Bevan Sidewalk Improvements | Local Roads, Bridges, and Active Transportation | \$ | 5,273 | Υ |
| Sidney | Bevan Park - Tourist Information Centre - Roof Replacement | Tourism Infrastructure | \$ | 43,582 | Υ |
| Sidney | Wellness Park - Resurfacing | Recreational Infrastructure | \$ | 25,986 | Υ |
| Sidney | Active Transportation Plan - Development | Capacity Building - Long-Term Infrastructure Planning | \$ | 52,000 | Υ |
| Sidney | Town of Sidney - Residential Street Light Replacement | Community Energy Systems | \$ | 8,647 | N |
| Sidney | Seaport Place Traffic Circle Improvements | Local Roads, Bridges, and Active Transportation | \$ | 5,561 | N |
| Sidney | Beacon Avenue West Roundabout | Local Roads, Bridges, and Active Transportation | \$ 1 | 05,181 | N |
| Silverton | Paving Upgrades - Alpha Lane and 3rd Street | Local Roads, Bridges, and Active Transportation | \$ | 87,980 | Υ |
| Silverton | Village Campground Waste Facility Installation | Tourism Infrastructure | \$ | 6,570 | Υ |
| Silverton | Village of Silverton Tree Management Plan | Capacity Building - Long-Term Infrastructure Planning | \$ | 3,600 | Υ |
| Slocan | Slocan Legion - Heritage Restoration | Cultural Infrastructure | \$ | 39,301 | Υ |
| | | Capacity Building - Integrated Community Sustainability | | | V |
| Slocan | Slocan Official Community Plan Update | Planning | \$ | 50,208 | Y |
| Slocan | 2022 Slocan Road Rehabilitation - Various Locations | Local Roads, Bridges, and Active Transportation | \$ | 10,097 | Υ |
| Slocan | Waterfront Breakwater Assessment & Planning | Capacity Building - Long-Term Infrastructure Planning | \$ | 7,808 | Υ |
| Consider and | Consider and Official Community Plant Undeta | Capacity Building - Integrated Community Sustainability | Φ 4 | 27,000 | V |
| Smithers | Smithers Official Community Plan Update | Planning | \$ 1 | 37,000 | Υ |
| Smithers | Sidewalk Accessibility Upgrades - Various Locations | Local Roads, Bridges, and Active Transportation | \$ | 49,579 | Υ |
| Smithers | Civic Centre Roof Replacement | Recreational Infrastructure | \$ 2 | 53,300 | Υ |
| Sooke | Roads & Sidewalk Improvements Program - Various Locations | Local Roads, Bridges, and Active Transportation | \$ 5 | 95,976 | N |
| Sooke | Church Road Construction | Local Roads, Bridges, and Active Transportation | \$ 1 | 91,317 | Υ |
| Sooke | West Coast Road - Active Transportation Plan Development | Capacity Building - Long-Term Infrastructure Planning | \$ | 39,571 | Υ |
| Sooke | Asset Management Capacity Building | Capacity Building - Asset Management | \$ | 34,500 | N |

2022 Canada Community-Buidling Fund Project List Projects as reported by Ultimate Recipients between January 1 and December 1, 2022

| T | he d | ata | found | with | this | repo | rt is | sub | iect t | to c | hange. |
|---|------|-----|-------|------|------|------|-------|-----|--------|------|--------|
| | | | | | | | | | | | |

| Ultimate Recipient | Project Title | Investment Category | Funds Spent | Completed |
|--------------------|--|---|---------------|-----------|
| TransLink | 2020 Conventional Bus Replacement | Public Transit | \$ 4,034,249 | N |
| TransLink | 2020 Conventional Bus - Expansion | Public Transit | \$ 34,080,079 | N |
| TransLink | 2020 HandyDART Fleet Replacement | Public Transit | \$ 5,169,268 | N |
| TransLink | 2021 HandyDART Vehicle Purchases for Fleet Expansion | Public Transit | \$ 1,230,778 | N |
| TransLink | 2021 Conventional 60-ft Hybrid Bus, 40-ft Hybrid Bus, and 40-ft Battery Electric Bus Purchases for Fleet Expansion | Public Transit | \$ 18,585 | N |
| TransLink | 2021 HandyDART Vehicle Purchases for Fleet Replacement | Public Transit | \$ 4,307,403 | N |
| TransLink | 2021 Community Shuttle Vehicle Purchases for Fleet Replacement | Public Transit | \$ 5,361,829 | |
| TransLink | Mark 1 SkyTrain Cars Refurbishment | Public Transit | \$ 2,055,528 | |
| TransLink | BCRTC Escalator Replacement | Public Transit | \$ 235,268 | |
| TransLink | Port Coquitlam Transit Centre Infrastructure to Support Battery Electric Buses | Public Transit | \$ 762,894 | |
| TransLink | 2023 HandyDART Replacement | Public Transit | \$ 5,307 | N |
| TransLink | 2022 HandyDART Vehicle Replacement | Public Transit | \$ 1,390,834 | N |
| TransLink | 2021 CMBC Service Support Vehicle Replacement | Public Transit | \$ 867,909 | N |
| Spallumcheen | Industrial Drive Improvements | Local Roads, Bridges, and Active Transportation | \$ 16,598 | N |
| Spallumcheen | Industrial Farming Hub - Long-term Viability Plan | Capacity Building - Long-Term Infrastructure Planning | \$ 75,475 | N |
| Sparwood | Elk River Pedestrian Crossing Lighting Installation | Local Roads, Bridges, and Active Transportation | \$ 130,725 | |
| Sparwood | Red Cedar Drive - Road Rehabilitation and Slope Stabilization | Local Roads, Bridges, and Active Transportation | \$ 93,696 | |
| Squamish-Lillooet | Pinecrest Sewer System - Grinder Pump Replacements | Wastewater | \$ 116,605 | N |
| Squamish-Lillooet | Asset Management Program Development | Capacity Building - Asset Management | \$ 830 | Υ |
| Squamish-Lillooet | Britannia Beach Water Treatment Plant Upgrades | Drinking Water | \$ 42,099 | N |
| Squamish-Lillooet | Britannia Beach Playground Replacement | Recreational Infrastructure | \$ 699 | N |
| Squamish-Lillooet | Broadband Connectivity in the Bridge River Valley | Broadband Connectivity | \$ 50,000 | Υ |
| Squamish-Lillooet | Gold Bridge Water Assets Replacement | Drinking Water | \$ 12,586 | N |
| Squamish-Lillooet | D'Arcy/Anderson Lake Dock and Park Enhancement | Recreational Infrastructure | \$ 13,858 | N |
| Squamish-Lillooet | Lillooet REC Centre - Energy Efficiency Upgrades | Community Energy Systems | \$ 148,762 | Υ |
| Squamish-Lillooet | Community of D'arcy - Drinking Water Upgrade - Phase 1 - Design | Drinking Water | \$ 2,700 | N |
| Squamish-Lillooet | Squamish Public Library Renovations | Cultural Infrastructure | \$ 50,000 | Υ |
| Squamish-Lillooet | Britannia Beach Sewer Computer Software Upgrade | Wastewater | \$ 17,750 | N |
| Squamish-Lillooet | Britannia Beach Water Alarm Upgrade | Drinking Water | \$ 21,437 | N |
| Squamish-Lillooet | Britannia Beach Firehall Training House Development | Fire Halls and Fire Stations | \$ 11,993 | N |
| Squamish-Lillooet | Furry Creek Water System Upgrade | Drinking Water | \$ 11,035 | N |
| Squamish-Lillooet | Furry Creek Sewer System Upgrade | Wastewater | \$ 16,000 | Υ |
| Squamish | Corridor Trail Improvements and Expansion | Recreational Infrastructure | \$ 353,150 | |
| Squamish | Transportation System - Improvements | Local Roads, Bridges, and Active Transportation | \$ 33,923 | Υ |
| Squamish | Sea-to-Sky Corridor - Electrical Vehicle Network Expansion | Community Energy Systems | \$ 11,832 | N |
| Squamish | Active Transportation Installations and Upgrades | Local Roads, Bridges, and Active Transportation | \$ 669,249 | Υ |
| Squamish | Brennan Park Arena - Dehumidifier Replacement | Community Energy Systems | \$ 213,233 | Υ |
| Squamish | Brennan Park Recreation Centre Revitalization | Recreational Infrastructure | \$ 21,211 | N |
| Squamish | Perth Drive - Sidewalk Upgrades | Local Roads, Bridges, and Active Transportation | \$ 52,615 | N |

| Ultimate Recipient | Project Title | Investment Category | Fun | nds Spent | Completed |
|--------------------|--|--|-----|-----------|-----------|
| Squamish | Transit Stop - Infrastructure Improvements | Public Transit | \$ | 19,652 | Υ |
| Strathcona | Electoral Area C Integrated Community Sustainability Plan | Capacity Building - Integrated Community Sustainability Planning | \$ | 53,042 | N |
| Strathcona | Quathiaski Cove - Village Trail System Construction | Recreational Infrastructure | \$ | 18,050 | N |
| Strathcona | Kyuquot Community Hall - Design and Construction | Cultural Infrastructure | \$ | 9,175 | N |
| Strathcona | Kw'as Park - Bridge Construction | Recreational Infrastructure | \$ | 69,500 | Υ |
| Strathcona | Kw'as Park - Capital Upgrades - Bridge Replacement #2 | Recreational Infrastructure | \$ | 15,180 | N |
| Strathcona | Carrington Park - Bridge Replacement | Recreational Infrastructure | \$ | 54,541 | Υ |
| Strathcona | Electoral Area D - Black Creek and Oyster Bay - Water Meter Replacement | Drinking Water | \$ | 7,500 | N |
| Strathcona | Electoral Area B - Broadband Connectivity Infrastructure Installation - Cortes Island | Broadband Connectivity | \$ | 435,160 | Υ |
| Strathcona | Electoral Area A - Salmon Brewster Trail Infrastructure Upgrade | Recreational Infrastructure | \$ | 18,178 | N |
| Strathcona | Electoral Area A - Legion Building Renovations | Cultural Infrastructure | \$ | 50,000 | Υ |
| Summerland | Summerland Integrated Solar Project - Engineering, Procurement, and Construction Phase | Community Energy Systems | \$ | 2,052,409 | N |
| Summerland | Municipal Buildings - LED Lighting Retrofit | Community Energy Systems | \$ | 19,292 | N |
| Summerland | Municipal Hall - HVAC Unit Replacement | Community Energy Systems | \$ | 10,013 | N |
| Summerland | Rotary Beach - Pier Replacement | Recreational Infrastructure | \$ | 3,000 | N |
| Summerland | Eneas Creek - Flood Mitigation Works | Disaster Mitigation | \$ | 250,202 | N |
| Summerland | Canyonview Watermain Replacement | Drinking Water | \$ | 705,000 | Υ |
| Summerland | James Avenue Storm Drainage Upgrades | Wastewater | \$ | 109,497 | Υ |
| Summerland | Victoria Road Upgrade - Agur Street to Dunham Avenue | Local Roads, Bridges, and Active Transportation | \$ | 10,406 | N |
| Summerland | Giant's Head Mountain Trails - Phases 3 & 4 | Recreational Infrastructure | \$ | 11,860 | N |
| Summerland | Summerland Arena - Refrigeration Retrofit | Sport Infrastructure | \$ | 19,256 | N |
| Sun Peaks | Sun Peaks Road - Street Light Solar Conversion and Upgrade | Community Energy Systems | \$ | 7,770 | Υ |
| Sun Peaks | Sun Peaks Centre Outdoor Hockey Scoreboard Installation | Sport Infrastructure | \$ | 15,355 | Υ |
| Sun Peaks | Sun Peaks Centre Performance Stage Installation | Recreational Infrastructure | \$ | 131,000 | Υ |
| Sun Peaks | Sun Peaks Centre Exterior Curtain Walls Installation | Recreational Infrastructure | \$ | 7,816 | N |
| Sunshine Coast | Coopers Green Hall - Building Replacement - Phase 1 | Cultural Infrastructure | \$ | 6,885 | N |
| Sunshine Coast | McNeil Lake Dam Upgrades | Drinking Water | \$ | 33,294 | N |
| Sunshine Coast | South Pender Harbour Water Treatment Plant Upgrades | Drinking Water | \$ | 7,224 | N |
| Sunshine Coast | Jolly Rodger Wastewater Treatment Plant Headworks Replacement | Wastewater | \$ | 2,351 | Υ |
| Sunshine Coast | Secret Cove Wastewater Treatment Plant Headworks Replacement | Wastewater | \$ | 2,404 | Υ |
| Sunshine Coast | Woodcreek Park - Wastewater Treatment Plant Collection System Design | Wastewater | \$ | 1,581 | N |
| Sunshine Coast | Langdale Waste Water Treatment Plant - Remediation | Wastewater | \$ | 532 | N |
| Sunshine Coast | Garden Bay Pump Station - Improvements Plan | Capacity Building - Long-Term Infrastructure Planning | \$ | 20,000 | Υ |
| Surrey | Newton Athletic Park South - Washroom & Changeroom Installation | Sport Infrastructure | \$ | 89,000 | N |
| Surrey | Crescent Park - Pickleball Court Installation | Sport Infrastructure | \$ | 503,064 | Υ |
| Surrey | Blackie Spit Park - Public Washroom Upgrade | Recreational Infrastructure | \$ | 200,000 | Υ |
| Surrey | The Glades Park - Entry Plaza and Covered Staging Area Installation | Cultural Infrastructure | \$ | 46,919 | N |

| Ultimate Recipient | Project Title | Investment Category | Fun | ds Spent | Completed |
|--------------------|--|---|-----|----------|-----------|
| Taylor | District Ice Centre Dehumidifier Replacement - Part 2 | Recreational Infrastructure | \$ | 30,825 | Y |
| Taylor | Kirkpatrick Park Playground Replacement | Recreational Infrastructure | \$ | 91,709 | Y |
| Telkwa | Morris Reservoir Refurbishment | Drinking Water | \$ | 27,598 | N |
| Telkwa | Bulkley River - Flood Mitigation Pathway Contingency | Disaster Mitigation | \$ | 31,507 | Y |
| Terrace | Grand Trunk Pathway Extension | Local Roads, Bridges, and Active Transportation | \$ | 442,070 | N |
| Thompson-Nicola | TNRD Regional Water Meter Program Installations | Drinking Water | \$ | 514,393 | Y |
| Thompson-Nicola | Community of Pritchard Sewer System - Rapid Infiltration Basin Discharge | Wastewater | \$ | 18,489 | N |
| Thompson-Nicola | Little Fort Community Hall Potable Water Supply Improvement | Drinking Water | \$ | 694 | Υ |
| Thompson-Nicola | Nicola Valley Fall Fair Washroom Construction | Tourism Infrastructure | \$ | 24,843 | N |
| Thompson-Nicola | Asset Management Planning | Capacity Building - Asset Management | \$ | 3,306 | N |
| Thompson-Nicola | Westwold Community Hall - Furnace Replacement | Community Energy Systems | \$ | 105 | Υ |
| Thompson-Nicola | Smith Pioneer Park Improvements - Phase 1 | Recreational Infrastructure | \$ | 114,388 | N |
| Thompson-Nicola | Loon Lake Community Hall Building Upgrades | Recreational Infrastructure | \$ | 88,400 | N |
| Thompson-Nicola | Lower Nicola Community Hall - Flooring Replacement | Recreational Infrastructure | \$ | 24,975 | Υ |
| Thompson-Nicola | Vavenby Community Park - Outdoor Rink Upgrades | Recreational Infrastructure | \$ | 100,139 | Υ |
| Thompson-Nicola | 2021 Candle Creek Mountain Bike Trail Expansion - Greasy Jungle | Recreational Infrastructure | \$ | 24,105 | Υ |
| Thompson-Nicola | Blue River Trail Infrastructure - Suspension Bridge | Local Roads, Bridges, and Active Transportation | \$ | 60,000 | Υ |
| Thompson-Nicola | Blue River Community Water System Chlorination | Drinking Water | \$ | 129,000 | Υ |
| Thompson-Nicola | Loon Lake Community Water System Upgrades | Drinking Water | \$ | 8,566 | N |
| Thompson-Nicola | 70 Mile House Volunteer Fire Hall Energy Efficiency Upgrades | Community Energy Systems | \$ | 73,080 | N |
| Thompson-Nicola | Walhachin Water System - 2022 Upgrades | Drinking Water | \$ | 11,402 | N |
| Thompson-Nicola | Spences Bridge Improvement District - Fire Hall Irrigation System Installation | Fire Halls and Fire Stations | \$ | 23,958 | Υ |
| Thompson-Nicola | Lac Le Jeune Transfer Station Road Infrastructure Upgrades | Solid Waste | \$ | 5,360 | N |
| Thompson-Nicola | Savona Water Supply - 2022 Upgrades | Drinking Water | \$ | 12,812 | N |
| Thompson-Nicola | Overlander Ski Club LED Lighting - 2022 Upgrades | Recreational Infrastructure | \$ | 105 | N |
| Thompson-Nicola | Del Oro Water System - 2022 Upgrades | Drinking Water | \$ | 8,506 | N |
| Thompson-Nicola | Monte Creek Fire Hall Construction | Fire Halls and Fire Stations | \$ | 4,150 | N |
| Thompson-Nicola | Nicola Valley Rodeo Association Capital Improvements | Recreational Infrastructure | \$ | 51,228 | N |
| Thompson-Nicola | City Of Merritt - Pickleball Courts Construction | Recreational Infrastructure | \$ | 130,000 | Υ |
| Thompson-Nicola | Barriere Forks Park Warming Hut Upgrades | Recreational Infrastructure | \$ | 2,936 | N |
| Thompson-Nicola | Latremouille Park Improvements | Recreational Infrastructure | \$ | 150,000 | Υ |
| Thompson-Nicola | Barriere Curling Rink Condensing Unit Replacement | Sport Infrastructure | \$ | 14,498 | Υ |
| Thompson-Nicola | Maple Mission Water System - 2022 Upgrades | Drinking Water | \$ | 6,082 | N |
| Thompson-Nicola | McLure Fire and Community Hall Addition and Renovations | Fire Halls and Fire Stations | \$ | 62,689 | N |
| Thompson-Nicola | Paul Lake Wastewater - Lift Station and Communication Upgrade | Wastewater | \$ | 25,659 | N |
| Thompson-Nicola | Evergreen Water System - 2022 Upgrades | Drinking Water | \$ | 6,082 | N |
| Thompson-Nicola | Lower Nicola Waterworks Improvement District - Water Meters Installation | Drinking Water | \$ | 144 | N |
| Thompson-Nicola | Black Pines Transfer Station - Road Infrastructure Upgrade | Solid Waste | \$ | 93,500 | Υ |
| Trail | Butler Park Stadium Lighting and Netting Installation | Recreational Infrastructure | \$ | 247,833 | N |

| Ultimate Recipient | Project Title | Investment Category | Funds Spent | Completed |
|--------------------|--|---|--------------|-----------|
| Valemount | Swift Creek Restoration - Drinking Water Source Protection | Drinking Water | \$ 199,558 | Y |
| Vancouver | Electric Vehicle Charging Stations - Supply and Installation - Vancouver | Community Energy Systems | \$ 450,000 | N |
| Vancouver | Kitsilano Fire Hall #12 - Seismic Upgrade | Fire Halls and Fire Stations | \$ 2,000,000 | N |
| Vancouver | Granville Bridge Structural Steel Rehabilitation - Phase 1 | Local Roads, Bridges, and Active Transportation | \$ 275,000 | N |
| Vancouver | Grandview Fire Hall #9 - Renewal and Expansion | Fire Halls and Fire Stations | \$ 68,263 | N |
| Vancouver | Marpole Community Centre - Renewal and Expansion | Recreational Infrastructure | \$ 2,350,512 | N |
| Vanderhoof | 2nd Street and 3rd Street Watermain Replacement | Drinking Water | \$ 981,499 | Υ |
| Vernon | 29th/30th Street Transportation Corridor - 39th Avenue Intersection | Local Roads, Bridges, and Active Transportation | \$ 359,112 | Υ |
| Vernon | Transit Infrastructure Improvements | Public Transit | \$ 61,621 | N |
| Vernon | Priority Drainage Improvement | Local Roads, Bridges, and Active Transportation | \$ 15,121 | N |
| Vernon | 37th Avenue Reconstruction - 27th Street to 31st Street | Local Roads, Bridges, and Active Transportation | \$ 25,384 | Υ |
| Vernon | Electric Vehicle Charging Stations Installation | Local Roads, Bridges, and Active Transportation | \$ 94,714 | N |
| Vernon | Pedestrian & Cycle Wayfinding Installation | Local Roads, Bridges, and Active Transportation | \$ 6,422 | N |
| Vernon | Okanagan Lake Access Development | Recreational Infrastructure | \$ 26,368 | N |
| Vernon | Sidewalk Ramp Installations - Various Locations | Local Roads, Bridges, and Active Transportation | \$ 6,649 | N |
| Victoria | Storm Drain Brick Main Assessment and Rehabilitation | Wastewater | \$ 768,664 | N |
| Victoria | Bicycle Network Construction - Victoria | Local Roads, Bridges, and Active Transportation | \$ 841,750 | N |
| Victoria | Quality System Tools (QST) for Asset Management | Capacity Building - Asset Management | \$ 82,900 | Υ |
| Victoria | David Foster Harbour Pathway Extension | Local Roads, Bridges, and Active Transportation | \$ 923,078 | N |
| Victoria | Fleet Electric Vehicle Replacement and Conversion Program | Community Energy Systems | \$ 195,527 | N |
| View Royal | Community Climate Action Plan Update | Capacity Building - Long-Term Infrastructure Planning | \$ 12,091 | Y |
| View Royal | View Royal Park Enhancement Construction | Recreational Infrastructure | \$ 24,624 | N |
| View Royal | Pedestrian Lighting Improvements - Various Locations | Local Roads, Bridges, and Active Transportation | \$ 40,400 | N |
| View Royal | Sustainable Infrastructure Replacement Plan - Development | Capacity Building - Long-Term Infrastructure Planning | \$ 9,100 | Υ |
| View Royal | LED Street Lighting Upgrade - Helmcken Road | Community Energy Systems | \$ 29,590 | N |
| View Royal | Long-term Infrastructure Planning - Municipal Building Energy Audit | Capacity Building - Long-Term Infrastructure Planning | \$ 15,375 | N |
| West Kelowna | 2019 Gellatly Powers Creek Bridge Replacement | Local Roads, Bridges, and Active Transportation | \$ 4,841 | Υ |
| West Kelowna | 2021 Shannon Lake, Bartley & Steven Roundabout Installation | Local Roads, Bridges, and Active Transportation | \$ 385,975 | N |
| West Kelowna | 2020 Glenrosa Sidewalk Installation - Glen Abbey Trails | Local Roads, Bridges, and Active Transportation | \$ 230,555 | N |
| West Kelowna | City of West Kelowna - 2022 Road Rehabilitation - Various Locations | Local Roads, Bridges, and Active Transportation | \$ 582,610 | |
| West Kelowna | 2019 Asset Management Plan Update | Capacity Building - Asset Management | \$ 166,505 | Υ |
| West Vancouver | Glenmore Park Sports Court Improvements | Recreational Infrastructure | \$ 42,740 | Υ |
| West Vancouver | Parc Verdun Stream, Trail Improvements & Sport Courts | Sport Infrastructure | \$ 90,939 | Υ |
| West Vancouver | West Vancouver Place for Sport - Track Replacement | Sport Infrastructure | \$ 32,594 | N |
| West Vancouver | Hugo Ray Pickleball Courts Installation | Sport Infrastructure | \$ 57,185 | N |
| Whistler | Waste Transfer Station - Debt Financing | Solid Waste | \$ 375,491 | N |
| Whistler | Whistler Landfill - Solid Waste Reconstruction | Solid Waste | \$ 19,633 | N |
| Whistler | Streetscape Waste Collection System Improvements | Solid Waste | \$ 76,182 | N |
| Whistler | Compost Facility Rehabiliation | Solid Waste | \$ 248,546 | N |
| Williams Lake | 2022 Pavement Rehabilitation Projects - Various Locations | Local Roads, Bridges, and Active Transportation | \$ 536,727 | Y |
| Zeballos | Zeballos Community Hall - Septic Upgrade | Cultural Infrastructure | \$ 60,900 | Υ |