District of Squamish Planning for Safe Development in the Floodplain

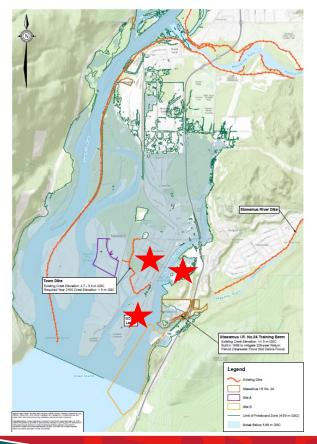
September 2023







Integrated Flood Hazard Management Plan







Objectives

Equitably reduce flood risk

Identify development opportunities

Integrated Flood Hazard Management Planning

Promote sustainable decisions

Create community supported solutions



Integrated Flood Hazard Management Plan

Phase 1

Background/Gap Analysis

Phase 2

Coastal Flood Mitigation Strategy

Phase 3

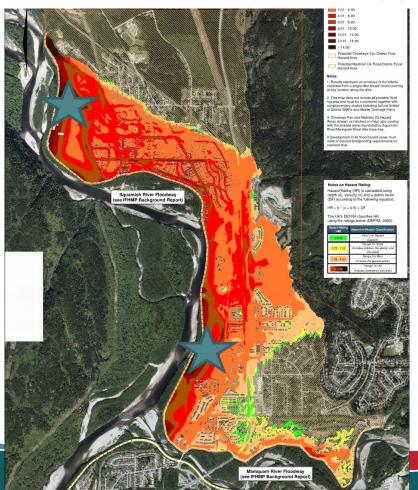
River Flood Mitigation Strategy

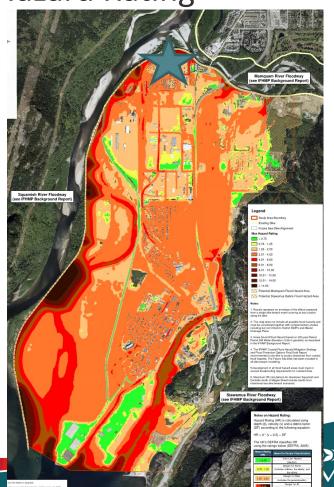
Phase 4

Integrated Flood Hazard Management Plan



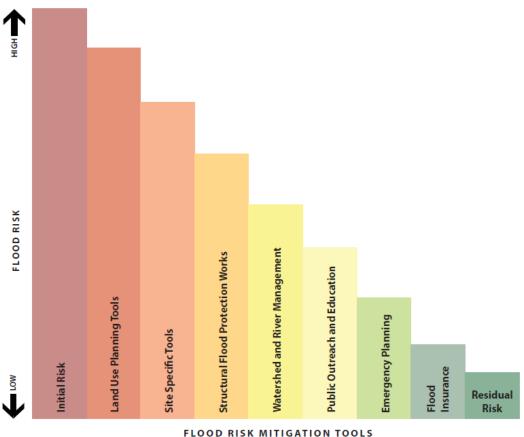
Floodplain Mapping – Hazard Rating





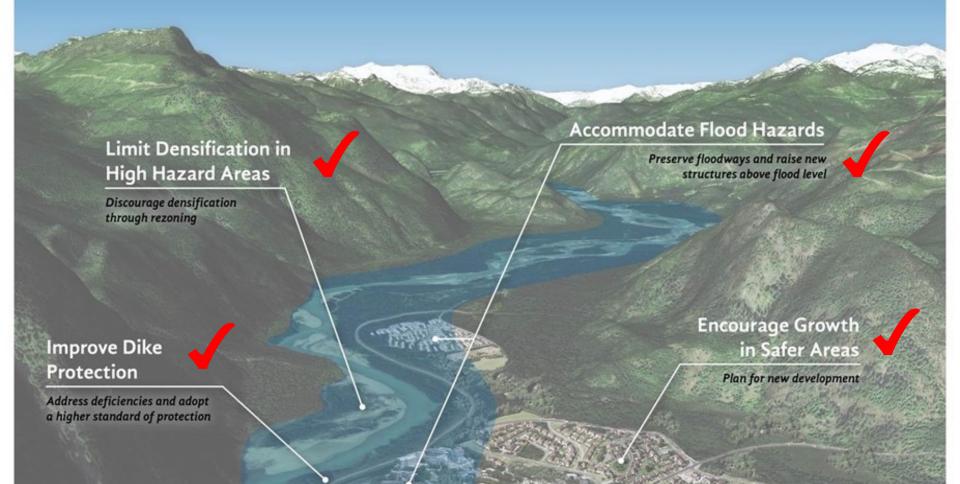
Risk Mitigation Strategies and Tools

Flood Risk Mitigation: Buying Down the Risk

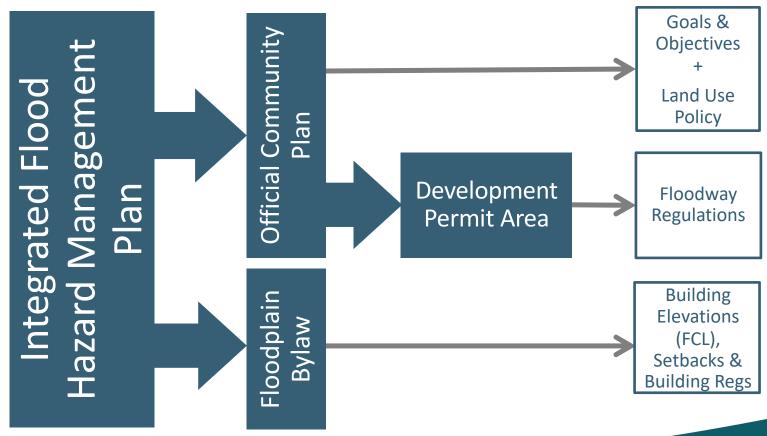




Mitigation Strategy Overview

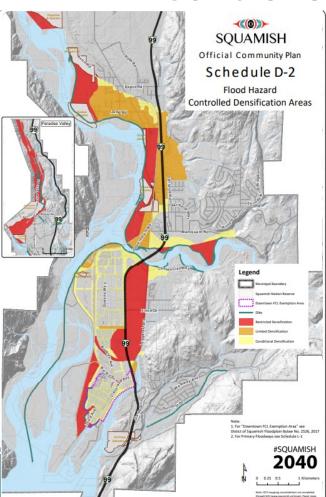


Flood Management Development Policy





Controlled Densification Areas



Restricted Densification Area –

highest risk areas where rezoning for more intensive land use is not supported

Limited Densification Area –

high risk area where specific conditions must be met to support rezoning, density limited to duplex density

Conditional Densification Area -

moderate risk area conditions must be met to support rezoning



Community Engagement

