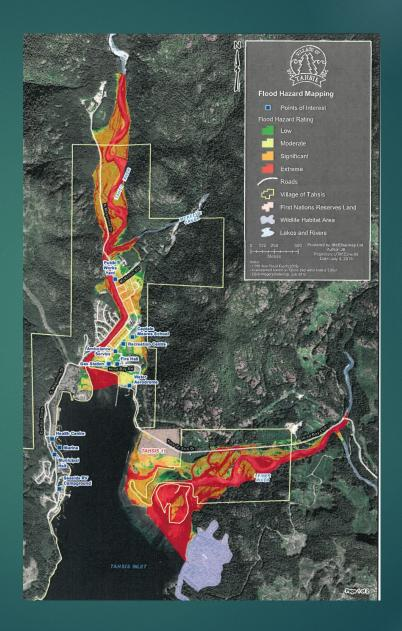
Climate Change Adaptation: Detention Pond

VILLAGE OF TAHSIS

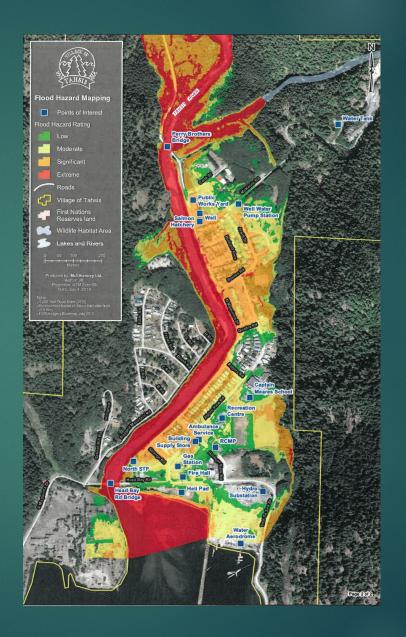
Flood Hazard Mapping

Village of Tahsis



Detail: flood hazard mapping

Village of Tahsis



Documentation of floods in Tahsis

Flood date: November 9, 1989

PROJECT NO: PB 5749 0101

TITLE: .Tahsis,..Leiner,..and Zeballos Rivers Floodplain Mapping



DATE: FEBRUARY 1992

ROLL NO.

TAHSIS (Photo 4)

Looking downstream at cross section 11 and flooded Maquinna Drive during November 9, 1989 flood. (Photo by Village of Tahsis)



TAHSIS (Photo 5)

Internal flooding on left bank in Pit between cross sections 9 and 10. November 9, 1989 flood. (Photo by Village of Tahsis)

1989 Tahsis floods news coverage

The Tahsis Inlet Outlet November 15, 1989



Flood Waters Threaten Residents

Staff Writers

That is recident rolled up

400mm, or 16 inches occurred
their part legs last week as The Thirths River except the
thresh Columbia reportineed.

The Control of the Section of the Section

wyord the algits and maileralia proteined disager.

Five habit: Words employed the control of th

flooding to occur during the attention as "the only road to Dowding scened to agree with 10 AM high tide.

Tahsis" was described by Constable Kimbler, he said, B.C.T.V. as one of the hardest
C.P.F.P. fire chief, Colin hit areas. The Tahsis/Gold (see Flood, page 3)

River road was closed to traf-fic on Thursday morning after flooding in the areas near

Gurney Contracting has been working on the road re-pairs. Mike Mountain, an equipment operator for the

Puddle Duck Play Centre Under Government Scrutiny

Tahsis Weather Report



The climatological station report providedby the Village's Public Works employees on November 10 recorded 560.9mm of rain already this month, with 312mm of rain causing lasts

The Inlet-Outlet will keep you up to date on future issues, for those of For those of you who don't, it will suffice to

The only play course for pre-tables in new concess for folia-tions. The control of the control of the control of the partners of the control of the control of the control of the quintenum.

At present, a government of cuttifuce as well as models of any problemping the control of the contr



Photos from November 9, 1989








Photo from November 9, 1989



Photos from November 23, 1990




Photos from November 23, 1990





Photos from December 3, 1990



New pump for detention pond



Detention pond: next steps

